CRITICAL FACILITIES

A comprehensive inventory of critical facilities in Broome County was developed from various sources including Broome County GIS and input from the Steering and Planning Committees. The inventory of critical facilities presented in this section represents the current state of this effort at the time of publication of the draft HMP and used for the risk assessment in Section 5.

Essential Facilities

This section provides information on emergency facilities, hospital and medical facilities, shelters, schools, and senior care and living facilities.

Critical Facilities are those facilities considered critical to the health and welfare of the population and that are especially important following a hazard. As defined for this HMP, critical facilities include essential facilities, transportation systems, lifeline utility systems, high-potential loss facilities, and hazardous material facilities.

Essential facilities are a subset of critical facilities that include those facilities that are important to ensure a full recovery following the occurrence of a hazard event. For the County risk assessment, this category was defined to include police, fire, EMS, schools/colleges, shelters, senior facilities, and medical facilities.

Emergency Facilities

For the purposes of this Plan, emergency facilities include Emergency Operation Centers (EOC), police, fire and emergency medical services (EMS). Table 4-10 through Table 4-13 provide an inventory of EOC, police stations, fire stations and EMS facilities in Broome County. Figure 4-18 displays the location of these facilities as based on the project critical facility inventory.

Table 4-10. Emergency Operation Centers in Broome County

		,			
Name	Address	Municipality	RCV	Building Type	Backup Power
Vestal EOC	3341 Vestal Parkway East	Vestal	TBD	Concrete	No
Union Command Center	3111 E Main Street	Union	TBD	Concrete	Yes
Endicott Command Center	1101 Park St	Endicott	TBD	Concrete	Yes
Johnson City Command Center	243 Main Street	Johnson City	TBD	Concrete	No
Town of Chenango Command Center	1529 NY Route 12	Chenango	TBD	Concrete	No
Conklin Station 1	5 Conklin Forks Road	Conklin (T)	\$126,322	Masonry	No
Kirkwood Code Office	41 Francis Street	Kirkwood (T)	TBD	Wood	No
Broome County Public Safety Facility	155 Lt. VanWinkle Drive	Dickinson (T)	TBD	Concrete	Yes
Binghamton University Police Station/Admin Building	4400 Vestal Parkway East	Vestal (T)	TBD	TBD	TBD
Vestal Company 4	3341 Vestal Parkway East	Vestal (T)	TBD	Concrete	TBD
Conklin Town Hall	1271 Conklin Road	Conklin (T)	\$2,136,743	Wood	TBD

Source: Broome County GIS

Notes:

RCV = Replacement cost value; T = Town; TBD = To be determined

Table 4-11. Police Stations in Broome County

Name	Address	Municipality	Туре	RCV	Building Type*	Backup Power
Binghamton Police Station		Binghamton (C)	Local	TBD	Concrete	TBD
Liberty Street Sub Station		Binghamton (C)	Local	TBD	Concrete	TBD
Sheriff's Office		Dickinson (T)	County	TBD	Concrete	TBD
Endicott Police Station	1101 Park St	Endicott (V)	Local	TBD	Concrete	Yes
Johnson City Police Station	33 Avenue C	Johnson City (V)	Local	TBD	Concrete	TBD
JCPD - Oakdale Mall Sub Station		Johnson City (V)	Local	TBD	Concrete	TBD
NYS Police Kirkwood Barricks	80 Crescent Drive	Kirkwood (T)	State	\$438,994	Wood	TBD
Port Dickinson Police Station		Port Dickinson (V)	Local	TBD	Concrete	TBD
Sherriff - Endwell Sub Station		Union (T)	County	TBD	Concrete	TBD
NYS Police Endwell Barricks	3121 E. Main St	Union (T)	State	TBD	Concrete	TBD
Vestal Police Station	605 Vestal Parkway West	Vestal (T)	Local	TBD	Concrete	Yes
VPD Sub Station		Vestal (T)	Local	TBD	TBD	TBD
NYS Police Whitney Point Barricks		Whitney Point (V)	State	TBD	Concrete	TBD
NYS Park Police – Chenango Valley State Park		Fenton (T)	State	TBD	TBD	TBD
NYS University Police – Binghamton University	4400 Vestal Parkway East	Vestal (T)	State	TBD	TBD	TBD
Village of Deposit Police	148 Front Street	Deposit (V)	Local	TBD	TBD	TBD
Sheriff – Hillcrest substation	1151 Hoyt Ave	Fenton (T)	County	TBD	TBD	TBD
Sheriff – Windsor substation		Windsor (T)	County	TBD	TBD	TBD
NYSP Crime Lab	44 Park Street	Fenton (T)	State	TBD	TBD	TBD

*HAZUS-MH 2.1 default building type
C = City; RCV = Replacement cost value; T = Town; TBD = To be determined; V = Village

Table 4-12. Ambulance Squads in Broome County

Name	Address	Municipality	Туре	RCV	Building Type*	Backup Power
Superior		Binghamton (C)	Ambulance	TBD	Concrete	TBD
Broome Volunteer ES		Binghamton (C)	Ambulance	TBD	Concrete	TBD
Chenango Ambulance	1135 Upper Front St	Chenango (T)	Ambulance	TBD	Concrete	TBD
Colesville Volunteer ES		Colesville (T)	Ambulance	TBD	Concrete	TBD
Deposit Ambulance		Deposit (V)	Ambulance	TBD	Concrete	TBD
Union Volunteer ES	323 Maple Street	Endicott (V)	Ambulance	TBD	Concrete	No
Union Volunteer ES	895 Riverside Drive	Johnson City (V)	Ambulance	TBD	Concrete	No
Maine Ambulance		Maine (T)	Ambulance	TBD	Concrete	TBD
Union Volunteer ES	8 S. Avenue B	Union (T)	Ambulance	TBD	Concrete	Yes
Vestal Volunteer ES	324 Myrtle St	Vestal (T)	Ambulance	TBD	Concrete	No
West Windsor Ambulance		Windsor (T)	Ambulance	TBD	Concrete	TBD
Windsor Ambulance		Windsor (V)	Ambulance	TBD	Concrete	TBD
Harpur's Ferry SVAS		Vestal (T)	Ambulance	TBD	TBD	TBD

*HAZUS-MH 2.1 default building type

C = City; RCV = Replacement cost value; T = Town; TBD = To be determined; V = Village

Table 4-13. Fire Stations in Broome County

Name	Address	Municipality	Туре	RCV	Building Type*	Backup Power
Chenango Forks		Barker (T)	Fire	TBD	Concrete	TBD
City of Binghamton Headquarter	38 Hawley St	Binghamton (C)	Fire	TBD	Concrete	TBD
City of Binghamton Engine 1	259 Conklin Ave.	Binghamton (C)	Fire	TBD	Concrete	TBD
City of Binghamton Engine 4	176 Robinson St.	Binghamton (C)	Fire	TBD	Concrete	TBD
City of Binghamton Quint 2	180 Main St	Binghamton (C)	Fire	TBD	Concrete	TBD
City of Binghamton Quint 3	39 W. State St.	Binghamton (C)	Fire	TBD	Concrete	TBD
City of Binghamton Engine 6	8 West St. (storage)	Binghamton (C)	Fire	TBD	Concrete	TBD
City of Binghamton – Training Center/Mechanics Facility	1 Belden St	Binghamton (C)	Fire	TBD		TBD
Town of Binghamton Station 1		Binghamton (T)	Fire	TBD	Concrete	TBD

						Backup
Name	Address	Municipality	Туре	RCV	Building Type*	Power
Town of Binghamton Station 2		Binghamton (T)	Fire	TBD	Concrete	TBD
Town of Binghamton Station 3		Binghamton (T)	Fire	TBD	Concrete	TBD
Chenango Bridge Station 1	13 Kattelville Rd	Chenango (T)	Fire	TBD	Concrete	TBD
Chenango Bridge Station 2	320 Kattelville Rd	Chenango (T)	Fire	TBD	Concrete	TBD
Chenango Fire Station 1	1045 Castle Creek Rd	Chenango (T)	Fire	TBD	Concrete	TBD
Chenango Fire Station 2	86 Castle Creek Rd	Chenango (T)	Fire	TBD	Concrete	TBD
Harpursville Station 1		Colesville (T)	Fire	TBD	Concrete	TBD
Sanitaria Springs		Colesville (T)	Fire	TBD	Concrete	TBD
WestColesville		Colesville (T)	Fire	TBD	Concrete	TBD
Ouaquaga		Colesville (T)	Fire	TBD	Concrete	TBD
Harpursville Station 2		Colesville (T)	Fire	TBD	Concrete	TBD
Conklin Station 1	1034 Conklin Road	Conklin (T)	Fire	\$510,519	Masonry	Yes
Conklin Station 3	135 Pierce Creek Road	Conklin (T)	Fire	\$55,574	Masonry	TBD
Conklin Station 2	655 Conklin Forks Road	Conklin (T)	Fire	\$126,322	Masonry	Yes
Deposit		Deposit (V)	Fire	TBD	Concrete	TBD
Prospect Terrace	Prospect & Girard Avenue	Dickinson (T)	Fire	TBD	Concrete	TBD
Endicott	1101 Park Street	Endicott (V)	Fire	TBD	Concrete	Yes
Port Crane Station 1		Fenton (T)	Fire	TBD	Concrete	TBD
Port Crane Station 2		Fenton (T)	Fire	TBD	Concrete	TBD
Hillcrest		Fenton (T)	Fire	TBD	Concrete	TBD
Johnson City Station 1	270 Floral Avenue	Johnson City (V)	Fire	TBD	Concrete	Yes
Johnson City Station 2	320 Harry L Drive	Johnson City (V)	Fire	TBD	Concrete	Yes
Kirkwood Station 1	295 Main Street	Kirkwood (T)	Fire	\$409,434	Masonry	No
Kirkwood Station 2	11 Trim Street	Kirkwood (T)	Fire	\$138,113	Masonry	No
Five Mile Point Station 1	16 Crescent Drive	Kirkwood (T)	Fire	\$731,698	Masonry	No
Five Mile Point Station 2	710 Old State Road	Kirkwood (T)	Fire	\$167,044	Masonry/Steel	No
Killawog		Lisle (T)	Fire	TBD	Concrete	TBD
Lisle		Lisle (T)	Fire	TBD	Concrete	TBD
Maine		Maine (T)	Fire	TBD	Concrete	TBD

Name	Address	Municipality	Туре	RCV	Building Type*	Backup Power
East Maine		Maine (T)	Fire	TBD	Concrete	TBD
Airport CFR		Maine (T)	Fire	TBD	Concrete	TBD
Glen Aubrey		Nanticoke (T)	Fire	TBD	Concrete	TBD
Nanticoke		Nanticoke (T)	Fire	TBD	Concrete	TBD
Port Dickinson		Port Dickinson (V)	Fire	TBD	Concrete	TBD
Triangle		Triangle (T)	Fire	TBD	Concrete	TBD
West Corners Station 1	500 Day Hollow Road	Union (T)	Fire	TBD	Concrete	Yes
Endwell Station 1	3508 Country Club Road	Union (T)	Fire	TBD	Concrete	Yes
Endwell Station 2	524 Davis Avenue	Union (T)	Fire	TBD	Concrete	Yes
Endwell Station 3	438 Chrysler	Union (T)	Fire	TBD	Concrete	Yes
West Endicott	113 N Page Avenue	Union (T)	Fire	TBD	Concrete	TBD
Union Center Station 1	1811 Un Cen Maine Hgwy	Union (T)	Fire	TBD	Concrete	Yes
Union Center Station 2	1209 Taft Avenue	Union (T)	Fire	TBD	Concrete	Yes
Choconut Center	1011 Stella Ireland Road	Union (T)	Fire	TBD	Concrete	No
West Corners Station 2	1230 Campville Rd	Union (T)	Fire	TBD	Concrete	No
Vestal Company 1	112 N. Main St	Vestal (T)	Fire	TBD	Concrete	No
Vestal Company 2	2517 SR 26	Vestal (T)	Fire	TBD	Concrete	No
Vestal Company 3	2164 Old Owego Road	Vestal (T)	Fire	TBD	Concrete	No
Vestal Company 4	3341 Vestal Parkway East	Vestal (T)	Fire	TBD	Concrete	No
Whitney Point		Whitney Point (V)	Fire	TBD	Concrete	TBD
WestWindsor		Windsor(T)	Fire	TBD	Concrete	TBD
Windsor Station 2		Windsor(T)	Fire	TBD	Concrete	TBD
Windsor Station 1		Windsor(V)	Fire	TBD	Concrete	TBD
Huron Emergency Services	1701 North Street	Endicott (V)	Fire	TBD		TBD

Source: Broome County GIS

*HAZUS-MH 2.1 default building type
C = City; RCV = Replacement cost value; T = Town; TBD = To be determined; V = Village

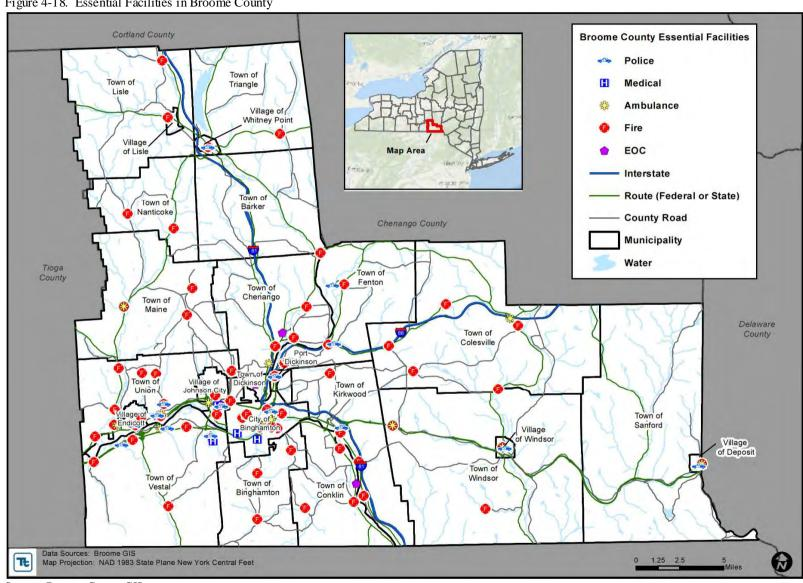


Figure 4-18. Essential Facilities in Broome County

Hospital and Medical Centers

Table 4-14 provides an inventory of hospitals and major medical facilities in Brome County.

Table 4-14. Medical Facilities in Broome County

Name	Address	Municipality	Replacement Cost	Building Type*	Backup Power
OUR LADY OF LOURDES HOSPITAL	169 Riverside Dr	Binghamton (C)	TBD	Concrete	TBD
UNITED HEALTH/BINGHAMTON GENERAL	20 Mitchell Ave	Binghamton (C)	TBD	Concrete	TBD
UNITED HEALTH/ WILSON HOSPITAL	33-57 Harrison St	Johnson City (V)	TBD	Concrete	Yes
Binghamton University Health Services	4400 Vestal Parkway	Vestal (T)	TBD	TBD	TBD

Source: Broome County GIS

*HAZUS-MH 2.1 default building type C = City; T= Town; TBD = To be determined; V = Village

Shelters

Table 4-15 and Table 4-16 provide an inventory of shelters in Broome County and Figure 4-19 displays these facilities. In the event of an emergency, it is best to consult your municipality to find out where to seek shelter.

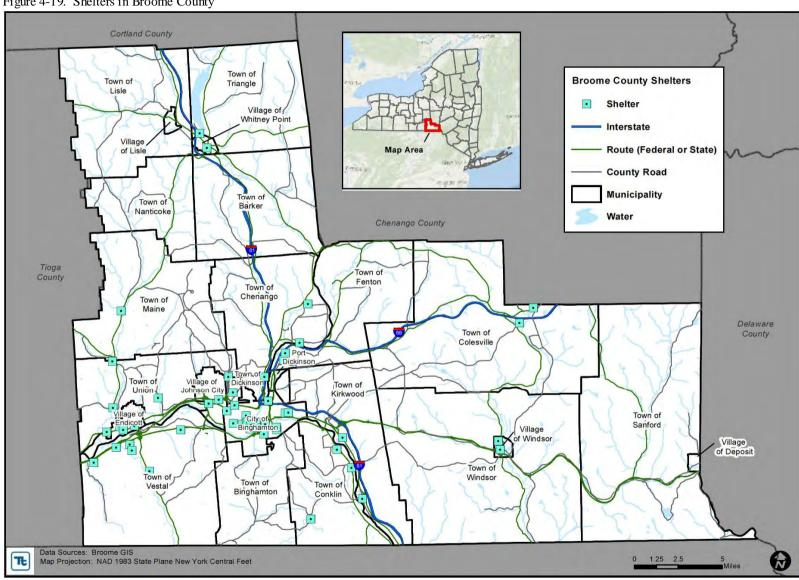


Figure 4-19. Shelters in Broome County

Table 4-15. Shelter Facilities in Broome County

2012 SIGNED SHELTER AGREEMENTS	Address	City/Village	County	Zip Code
Allen Memorial Baptist Church	8 Church Street	Candor	Tioga	13743
Binghamton City School District (5 buildings)	Hawley Street	Binghamton	Broome	13901
Binghamton First Church of the Nazarene	1282 Chenango Street	Binghamton	Broome	13901
Calvary Baptist Tabernacle Church	729 Main Street	Vestal	Broome	13850
Candor Cental School District	One Academe Street	Candor		13743
Chenango Bridge United Methodist Church	740 River Road	Binghamton	Broome	13901
Chenango Forks Central School District (1 building)	One Gordon Drive	Binghamton	Broome	13901
Glen Aubrey Fire Company	3800 State Rte 26	Whitney Point	Broome	13862
Harpursville Central School District (1 building)	54 Main Street	Harpursville	Broome	13787
Holy Nativity Lutheran Church	312-314 E Main St	Endicott	Broome	13760
John Handte American Legion Memorial #89	118 S. Jensen Road	Vestal	Broome	13850
Johnson City Senior Center	30 Brocton Street	Johnson City	Broome	13790
Maine-Endwell Central School District (3 buildings)	712 Farm to Market Rd	Endwell	Broome	13760
Our Lady Of Good Counsel Church	701 W Main Street	Endicott	Broome	13760
Ross Corners Christian Academy	2101 Owego Road	Vestal	Broome	13850
Seton Catholic Central Jr./Sr. High (1 building)	70 Seminary Avenue	Binghamton	Broome	13905
Spencer-VanEtten Central School District (2 buildings)	7 Langford Street	Van Etten	Chemung	14889
Sts. Cyril & Methof Church	148 Clinton Street	Binghamton	Broome	13905
Trinity Memorial Church	44 Main Street	Binghamton	Broome	13905
Valleyview Alliance Church	11 Foster Road	Vestal	Broome	13850
Vestal United Methodist Church	328 Main Street	Vestal	Broome	13850
Waverly Central School District (2 builldings)	15 Frederick Streeet	Waverly	Chemung	14892
Whitney Point Central School District (3 buildings)	10 Keibel Road	Whitney Point	Broome	13862

Table 4-16. Sheltering Agreements in Broome County

Facility	Address	Municipality	Primary Contact	Phone	Capacity	Replace- ment Cost	Building Type	Back Up Power (Y <i>I</i> N)
Broome County Veterans Memorial Arena		Binghamton (C)	TBD	TBD	TBD	TBD	TBD	TBD
Boulevard United Methodist Church		Binghamton (C)	TBD	TBD	TBD	TBD	TBD	TBD
Christ Church		Binghamton (C)	TBD	TBD	TBD	TBD	TBD	TBD
Conklin Avenue First Baptist		Binghamton (C)	TBD	TBD	TBD	TBD	TBD	TBD

Facility	Address	Municipality	Primary Contact	Phone	Capacity	Replace- ment Cost	Building Type	Back Up Power (Y <i>I</i> N)
Church								
East Side Congregational Church		Binghamton (C)	TBD	TBD	TBD	TBD	TBD	TBD
Fairview United Methodist Church		Binghamton (C)	TBD	TBD	TBD	TBD	TBD	TBD
High Street United Methodist Church		Binghamton (C)	TBD	TBD	TBD	TBD	TBD	TBD
Saint Patrick's Church		Binghamton (C)	TBD	TBD	TBD	TBD	TBD	TBD
Saints Cyril & Method Church		Binghamton (C)	TBD	TBD	TBD	TBD	TBD	TBD
Seton Catholic Central School		Binghamton (C)	TBD	TBD	TBD	TBD	TBD	TBD
West Presbyterian Church		Binghamton (C)	TBD	TBD	TBD	TBD	TBD	TBD
Tabernacle United Methodist Church		Binghamton (C)	TBD	TBD	TBD	TBD	TBD	TBD
Trinity Memorial Church		Binghamton (C)	TBD	TBD	TBD	TBD	TBD	TBD
Calvin Coolidge School	261 ROBINSON ST	Binghamton (C)	TBD	TBD	TBD	TBD	TBD	TBD
Benjamin Franklin ES	262 CONKLIN AVE	Binghamton (C)	TBD	TBD	TBD	TBD	TBD	TBD
Thomas Jefferson School	151 HELEN ST	Binghamton (C)	TBD	TBD	TBD	TBD	TBD	TBD
MacArthur School	1123 VESTAL AVE	Binghamton (C)	TBD	TBD	TBD	TBD	TBD	TBD
Theodore Roosevelt School	9 OGDEN ST	Binghamton (C)	TBD	TBD	TBD	TBD	TBD	TBD
Woodrow Wilson School	287 PROSPECT ST	Binghamton (C)	TBD	TBD	TBD	TBD	TBD	TBD
East MS	167 E FREDERICK ST	Binghamton (C)	TBD	TBD	TBD	TBD	TBD	TBD
Binghamton City School District (5 buildings)	Hawley Street	Binghamton (C)	TBD	TBD	TBD	TBD	TBD	TBD
Binghamton First Church of the Nazarene	1282 Chenango Street	Binghamton (C)	TBD	TBD	TBD	TBD	TBD	TBD
Chenango Bridge United Methodist Church	740 River Road	Binghamton (C)	TBD	TBD	TBD	TBD	TBD	TBD
Chenango Forks Central School District (1 building)	One Gordon Drive	Binghamton (C)	TBD	TBD	TBD	TBD	TBD	TBD
Seton Catholic Central Jr./Sr. High (1 building)	70 Seminary Avenue	Binghamton (C)	TBD	TBD	TBD	TBD	TBD	TBD
Sts. Cyril & Methof Church	148 Clinton Street	Binghamton (C)	TBD	TBD	TBD	TBD	TBD	TBD
Trinity Memorial Church	44 Main Street	Binghamton (C)	TBD	TBD	TBD	TBD	TBD	TBD

Facility	Address	Municipality	Primary Contact	Phone	Capacity	Replace- ment Cost	Building Type	Back Up Power (Y/N)
West MS	W MIDDLE AVE	Binghamton (C)	TBD	TBD	TBD	TBD	TBD	TBD
Binghamton HS	31 MAIN ST	Binghamton (C)	TBD	TBD	TBD	TBD	TBD	TBD
Horace Mann School	30 COLLEGE ST	Binghamton (C)	TBD	TBD	TBD	TBD	TBD	TBD
Brookside ES	3849 SADDLEMIRE RD	Binghamton (T)	TBD	TBD	TBD	TBD	TBD	TBD
First United Methodist Church	740 River Rd	Chenango (T)	TBD	TBD	TBD	TBD	TBD	TBD
Valley Christian Reformed Church	1452 River Rd	Chenango (T)	TBD	TBD	TBD	TBD	TBD	TBD
Chenango Fire Station 2	1045 Castle Creek Rd	Chenango (T)	TBD	TBD	TBD	TBD	TBD	TBD
Chenango Station 1	86 Castle Creek Rd	Chenango (T)	TBD	TBD	TBD	TBD	TBD	TBD
John R. Harshaw Primary School	6 PATCH RD	Chenango (T)	TBD	TBD	TBD	TBD	TBD	TBD
Chenango Forks HS	ONE GORDON DR	Chenango (T)	TBD	TBD	TBD	TBD	TBD	TBD
Chenango Forks MS	ONE GORDON DR	Chenango (T)	TBD	TBD	TBD	TBD	TBD	TBD
Nineveh Presbyterian Church		Colesville (T)	TBD	TBD	TBD	TBD	TBD	TBD
W. A. Olmsted School	P O BOX 147	Colesville (T)	TBD	TBD	TBD	TBD	TBD	TBD
Harpursville JSHS	P O BOX 147	Colesville (T)	TBD	TBD	TBD	TBD	TBD	TBD
Conklin Presbyterian Church	1175 Conklin Road	Conklin (T)	Karla Toman	607-775-0365		\$1,809,751	Wood	No
Conklin Forks United Methodist Church	4420 Brady Hill Road	Conklin (T)	William Puckey	607-773-0360		\$342,826	Wood	No
Susquehanna Valley Valley SHS	655 Conklin Forks Road	Conklin (T)	Gerardo Tagliaferr i	607-775-0170			Masonry	Yes
Deposit Fire Station		Deposit (V)	TBD	TBD	TBD	TBD	TBD	TBD
Thomas J. Watson		Deposit (V)	TBD	TBD	TBD	TBD	TBD	TBD
Deposit HS	171 SECOND ST	Deposit (V)	TBD	TBD	TBD	TBD	TBD	TBD
Nimmonsburg United Methodist Church		Dickinson (T)	TBD	TBD	TBD	TBD	TBD	TBD
Broome Developmental Center		Dickinson (T)	TBD	TBD	TBD	TBD	TBD	TBD
Broome Community College		Dickinson (T)	TBD	TBD	TBD	TBD	TBD	TBD
BOCES	435 GLENWOOD RD	Dickinson (T)	TBD	TBD	TBD	TBD	TBD	TBD
Saint Paul's Episcopal Church		Endicott (V)	TBD	TBD	TBD	TBD	TBD	TBD
Central United Methodist Church		Endicott (V)	TBD	TBD	TBD	TBD	TBD	TBD

Facility	Address	Municipality	Primary Contact	Phone	Capacity	Replace- ment Cost	Building Type	Back Up Power (Y/N)
Holy Nativity Lutheran Church	312-314 E Main St	Endicott (V)	TBD	TBD	TBD	TBD	TBD	TBD
Jennie F. Snapp MS	101 LODER AVE	Endicott (V)	TBD	TBD	TBD	TBD	TBD	TBD
Union Endicott HS	1200 E MAIN ST	Endicott (V)	TBD	TBD	TBD	TBD	TBD	TBD
Our Lady Of Good Counsel Church	701 W Main Street	Endicott (V)	TBD	TBD	TBD	TBD	TBD	TBD
Maine-Endwell Central School District (3 buildings)	712 Farm to Market Rd	Endwell (H)	TBD	TBD	TBD	TBD	TBD	TBD
Ogden-Hillcrest United Methodist Church		Fenton (T)	TBD	TBD	TBD	TBD	TBD	TBD
Children's Home of Wyoming Conference		Fenton (T)	TBD	TBD	TBD	TBD	TBD	TBD
Port Crane Station 1		Fenton (T)	TBD	TBD	TBD	TBD	TBD	TBD
Chenango Valley JSHS	1160 CHENANGO ST	Fenton (T)	TBD	TBD	TBD	TBD	TBD	TBD
Harpursville Central School District (1 building)	54 Main Street	Harpursville	TBD	TBD	TBD	TBD	TBD	TBD
All Saints Episcopal Church	475 Main St	Johnson City (V)	TBD	TBD	TBD	TBD	TBD	TBD
Johnson City Senior Center	30 Brocton Street	Johnson City	TBD	TBD	TBD	TBD	TBD	TBD
Davis College		Johnson City (V)	TBD	TBD	TBD	TBD	TBD	TBD
Johnson City SHS	666 REYNOLDS RD	Johnson City (V)	No Contact	TBD	TBD	TBD	TBD	Yes
Saint Mary's Parish Center	975 NYS Route 11	Kirkwood (T)	Patricia Wood	607-775-0086	1000	\$1,403,772	Wood	No
Kirkwood United Methodist Church	4 Bridge Street	Kirkwood (T)	Diane Prentice	607-7753785	?	\$232,076	Masonry/ Wood	No
Floyd Bell ES	15 GOLDEN ST	Kirkwood (T)	Jason Andrews	607-655-8216	?	\$2,691,950	Masonry	No
C.R. Weeks ES	440 FOLEY RD	Kirkwood (T)	Jason Andrews	607-655-8216	?	\$2,184,276	Masonry	No
Maine Memorial School	2693 MAIN ST	Maine (T)	TBD	TBD	TBD	TBD	TBD	No
Nanticoke Fire Station		Nanticoke (T)	TBD	TBD	TBD	TBD	TBD	TBD
Port Dickinson ES	1160 CHENANGO ST	Port Dickinson (V)	TBD	TBD	TBD	TBD	TBD	TBD
Whitney Point MS	RT 11	Triangle (T)	TBD	TBD	TBD	TBD	TBD	TBD
Whitney Point SHS	KEIBEL RD	Triangle (T)	TBD	TBD	TBD	TBD	TBD	TBD
Caryl E. Adams Primary School	KEIBEL RD	Triangle (T)	TBD	TBD	TBD	TBD	TBD	TBD

Facility	Address	Municipality	Primary Contact	Phone	Capacity	Replace- ment Cost	Building Type	Back Up Power (Y/N)
Our Lady of Angels Church		Union (T)	TBD	TBD	TBD	TBD	TBD	TBD
American Legion Post 1305		Union (T)	TBD	TBD	TBD	TBD	TBD	TBD
Endwell Station 1		Union (T)	TBD	TBD	TBD	TBD	TBD	Yes
Homer Brink School	3618 BRIAR LN	Union (T)	TBD	TBD	TBD	TBD	TBD	N
Maine-Endwell MS	1119 FARM-TO- MARKT RD	Union (T)	TBD	TBD	TBD	TBD	TBD	No
Maine-Endwell SHS	750 FARM-TO- MARKET RD	Union (T)	TBD	TBD	TBD	TBD	TBD	No
Charles F. Johnson, Jr. ES	715 PADEN ST	Union (T)	TBD	TBD	TBD	TBD	TBD	No
Ann G. MCGuinness IS	1301 UNION CTR- MNE HW	Union (T)	TBD	TBD	TBD	TBD	TBD	No
George F Johnson	999 TAFT AVE	Union (T)	TBD	TBD	TBD	TBD	TBD	No
Ross Corners Baptist Church	2101 Owego Road	Vestal (T)	TBD	TBD	TBD	TBD	TBD	TBD
Calvary Baptist Tabernacle	729 Main Street	Vestal (T)	TBD	TBD	TBD	TBD	TBD	TBD
Memorial Park Baptist Church		Vestal (T)	TBD	TBD	TBD	TBD	TBD	TBD
Valleyview Alliance Church	11 Foster Road	Vestal (T)	TBD	TBD	TBD	TBD	TBD	TBD
Vestal United Methodist Church	328 Main Street	Vestal (T)	TBD	TBD	TBD	TBD	TBD	TBD
Vestal American Legion Post 89		Vestal (T)	TBD	TBD	TBD	TBD	TBD	TBD
Glenwood ES	337 JONES RD	Vestal (T)	Dr. Allen	757-2212	NOT SIGNED WITH RED CROSS	TBD	TBD	TBD
Binghamton University		Vestal (T)	TBD	TBD	TBD	TBD	TBD	TBD
African Rd ES	600 S BENITA BLVD	Vestal (T)	Dr. Allen	757-2212	NOT SIGNED WITH RED CROSS	TBD	TBD	TBD
Vestal Hills ES	709 COUNTRY CLUB RD	Vestal (T)	Dr. Allen	757-2212	NOT SIGNED WITH RED CROSS	TBD	TBD	TBD
Vestal SHS	205 WOODLAWN DR	Vestal (T)	Dr. Allen	757-2212	NOT SIGNED WITH RED CROSS	TBD	TBD	TBD
John Handte American Legion	118 S. Jensen	Vestal (T)	TBD	TBD	TBD	TBD	TBD	TBD

Facility	Address	Municipality	Primary Contact	Phone	Capacity	Replace- ment Cost	Building Type	Back Up Power (Y/N)
Memorial #89	Road							
Glen Aubrey Fire Company	3800 State Rte 26	Whitney Point (V)	TBD	TBD	TBD	TBD	TBD	TBD
Whitney Point United Methodist Church		Whitney Point (V)	TBD	TBD	TBD	TBD	TBD	TBD
Whitney Point Fire Station		Whitney Point (V)	TBD	TBD	TBD	TBD	TBD	TBD
Whitney Point Central School District (3 buildings)	10 Keibel Road	Whitney Point	TBD	TBD	TBD	TBD	TBD	TBD
Windsor Central HS	1191 N Y RT 79	Windsor (T)	TBD	TBD	TBD	TBD	TBD	TBD
Windsor United Methodist Church		Windsor (V)	TBD	TBD	TBD	TBD	TBD	TBD
A.F. Palmer ES	213 MAIN ST	Windsor (V)	TBD	TBD	TBD	TBD	TBD	TBD
Windsor Central MS	213 MAIN ST	Windsor (V)	TBD	TBD	TBD	TBD	TBD	TBD
Tioga Hills Elementary School	40-48 Glann Road	Apalachin (Tioga County)	TBD	TBD	TBD	TBD	TBD	TBD

Source:

Notes:

*HAZUS-MH 2.1 default building type

City Town T

TBD = To be determined

Village

Schools

The Broome County Government website indicates the Broome-Tioga Board of Cooperative Educational Services (BOCES) district serves 15 school districts with nearly 35,000 students in kindergarten to grade 12, as well as many other adult programs. In total, there are 19 school districts serving the County. In addition, Broome County is home to the following colleges and universities (Binghamton University, Broome Community College, Davis College and Ridley Lowel Business & Technical Institute). Refer to Figure 4-20 and Table 4-17 for the schools in Broome County. Table 4-18 lists the colleges in Broome County.

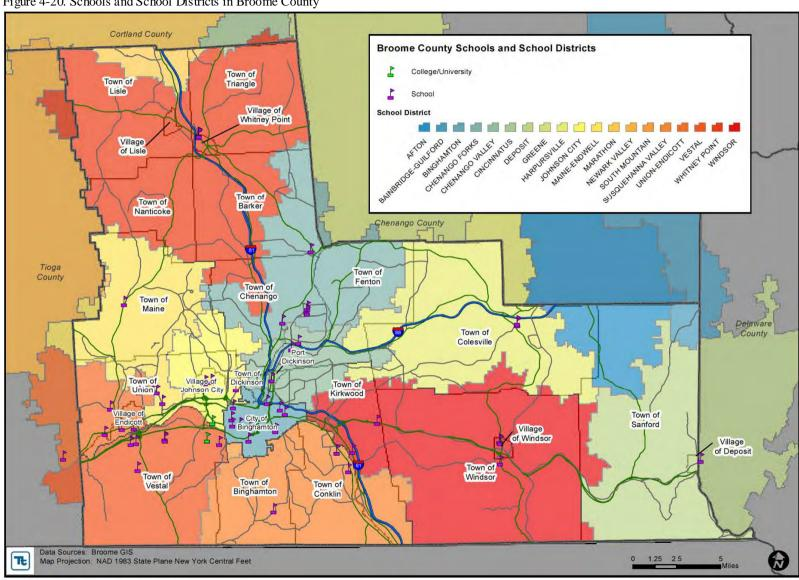


Figure 4-20. Schools and School Districts in Broome County

Table 4-17. Schools in Broome County

Table 4-17. Schools In Broome County								
					Designated		Building	Backup
Name CHARLOTTE KENYON ES	Address 6633 N Y RT 79	Municipality Barker (T)	Type of Facility	Enroll	Shelter	RCV	Type* Masonry	Power
CALVIN COOLIDGE SCHOOL	261 ROBINSON ST	Binghamton (C)	Elementary School	TBD	TBD	TBD	Masonry	TBD
		1		TBD	TBD	TBD	•	TBD
BENJAMIN FRANKLIN ES	262 CONKLIN AVE	Binghamton (C)	Elementary School	TBD	TBD	TBD	Masonry	TBD
THOMAS JEFFERSON SCHOOL	151 HELEN ST	Binghamton (C)		TBD	TBD	TBD	Masonry	TBD
MACARTHUR SCHOOL	1123 VESTAL AVE	Binghamton (C)		TBD	TBD	TBD	Masonry	TBD
THEODORE ROOSEVELT SCHOOL	9 OGDEN ST	Binghamton (C)		TBD	TBD	TBD	Masonry	TBD
WOODROW WILSON SCHOOL	287 PROSPECT ST	Binghamton (C)		TBD	TBD	TBD	Masonry	TBD
EAST MS	167 E FREDERICK ST	Binghamton (C)	Middle School	TBD	TBD	TBD	Masonry	TBD
WEST MS	W MIDDLE AVE	Binghamton (C)	Middle School	TBD	TBD	TBD	Masonry	TBD
BINGHAMTON HS	31 MAIN ST	Binghamton (C)	High School	TBD	TBD	TBD	Masonry	TBD
HORACE MANN SCHOOL	30 COLLEGE ST	Binghamton (C)		TBD	TBD	TBD	Masonry	TBD
BROOKSIDE ES	3849 SADDLEMIRE RD	Binghamton (T)	Elementary School	TBD	TBD	TBD	Masonry	TBD
JOHN R. HARSHAW PRIMARY SCHOOL	6 PATCH RD	Chenango (T)	Elementary School	TBD	TBD	TBD	Masonry	TBD
CHENANGO FORKS HS	ONE GORDON DR	Chenango (T)	High School	TBD	TBD	TBD	Masonry	TBD
CHENANGO FORKS MS	ONE GORDON DR	Chenango (T)	Middle School	TBD	TBD	TBD	Masonry	TBD
CHENANGO BRIDGE ES	1160 CHENANGO ST	Chenango (T)	Elementary School	TBD	TBD	TBD	Masonry	TBD
CENTRAL BAPTIST CHRISTIAN ACADEMY	1606 NYS RT 12	Chenango (T)		TBD	TBD	TBD	Masonry	TBD
W.A. OLMSTED ES	P O BOX 147	Colesville (T)	Elementary School	TBD	TBD	TBD	Masonry	TBD
HARPURSVILLE JSHS	P O BOX 147	Colesville (T)	Junior/High	TBD	TBD	TBD	Masonry	TBD
F.P. DONNELLY SCHOOL	1168 CONKLIN RD	Conklin (T)	Elementary	TBD	No	\$2,577,451	Masonry	Yes
RICHARD T. STANK JHS	1040 CONKLIN RD	Conklin (T)	Junior School	TBD	No	TBD	Masonry	Yes
SUSQUEHANNA VALLEY SHS	1040 CONKLIN RD	Conklin (T)	High School	TBD	Yes	TBD	Masonry	Yes
DEPOSIT HS	171 SECOND ST	Deposit (V)	High School	TBD	TBD	TBD	Masonry	TBD
THOMAS J. WATSON		Deposit (V)		TBD	TBD	TBD	Masonry	TBD
BOCES	435 GLENWOOD RD	Dickinson (T)		TBD	TBD	TBD	Masonry	TBD
JENNIE F. SNAPP MS	101 LODER AVE	Endicott (V)	Middle	TBD	TBD	TBD	Masonry	TBD

Name	Address	Municipality	Type of Facility	Enroll	Designated Shelter	RCV	Building Type*	Backup Power
UNION ENDICOTT HS	1200 E MAIN ST	Endicott (V)	High School	TBD	TBD	TBD	Masonry	TBD
CHENANGO VALLEY JSHS	1160 CHENANGO ST	Fenton (T)	Junior/High	TBD	TBD	TBD	Masonry	TBD
JOHNSON CITY SHS	666 REYNOLDS RD	Johnson City (V)	High School	TBD	TBD	TBD	Masonry	TBD
JOHNSON CITY MS ES	601COLUMBIA DR	Johnson City (V)	Primary-middle	TBD	TBD	TBD	Masonry	TBD
FLOYD BELL ES	15 GOLDEN ST	Kirkwood (T)	Elementary	TBD	Yes	\$2,691,950	Masonry	No
C.R. WEEKS ES	440 FOLEY RD	Kirkwood (T)	Elementary	TBD	Yes	\$2,184,276	Masonry	No
MAINE MEMORIAL SCHOOL	2693 MAIN ST	Maine (T)		TBD	TBD	TBD	Masonry	No
PORT DICKINSON ES	1160 CHENANGO ST	Port Dickinson (V)	Elementary	TBD	TBD	TBD	Masonry	TBD
WHITNEY POINT IS	RT11	Triangle (T)		TBD	TBD	TBD	Masonry	TBD
WHITNEY POINT MS	RT11	Triangle (T)	Middle School	TBD	TBD	TBD	Masonry	TBD
WHITNEY POINT SHS	KEIBEL RD	Triangle (T)		TBD	TBD	TBD	Masonry	TBD
CARYL E. ADAMS PRIMARY SCHOOL	KEIBEL RD	Triangle (T)		TBD	TBD	TBD	Masonry	TBD
HOMER BRINK SCHOOL	3618 BRIAR LN	Union (T)	Elementary	TBD	TBD	TBD	Masonry	No
MAINE-ENDWELL MS	1119 FARM-TO-MARKT RD	Union (T)	Middle	TBD	TBD	TBD	Masonry	No
MAINE-ENDWELL SHS	750 FARM-TO-MARKET RD	Union (T)	High School	TBD	TBD	TBD	Masonry	No
CHARLES F. JOHNSON, JR. ES	715 PADEN ST	Union (T)	Elementary	TBD	TBD	TBD	Masonry	TBD
ANN G. MCGUINNESS IS	1301 UNION CTR-MNE HW	Union (T)	Elementary	TBD	TBD	TBD	Masonry	TBD
GEORGE F JOHNSON	999 TAFT AVE	Union (T)	Elementary	TBD	TBD	TBD	Masonry	TBD
AFRICAN ROAD ES	600 S BENITA BLVD	Vestal (T)	Elementary	260	No	TBD	Masonry	TBD
CLAYTON AVE ES	209 CLAYTON AVE	Vestal (T)	Elementary	292	No	TBD	Masonry	TBD
GLENWOOD ES	337 JONES RD	Vestal (T)	Elementary	283	No	TBD	Masonry	TBD
VESTAL HILLS ES	709 COUNTRY CLUB RD	Vestal (T)	Elementary	297	No	TBD	Masonry	TBD
VESTAL MS	600 S BENITA BLVD	Vestal (T)	Middle	858	No	TBD	Masonry	TBD
VESTAL SHS	205 WOODLAWN DR	Vestal (T)	High School	1152	No	TBD	Masonry	TBD
WINDSOR CENTRAL HS	1191 NY RT79	Windsor (T)		TBD	TBD	TBD	Masonry	TBD
A.F. PALMER ES / WINDSOR CENTR	213 MAIN ST	Windsor (V)		TBD	TBD	TBD	Masonry	TBD

Name	Address	Municipality	Type of Facility	Enroll	Designated Shelter	RCV	Building Type*	Backup Power
WINDSOR CENTRAL MS	213 MAIN ST	Windsor (V)		TBD	TBD	TBD	Masonry	TBD

Source: Broome County GIS *HAZUS-MH 2.1 default building type

C City

Replacement Cost Value RCV =

T Town

TBD = To be determined

Village

Table 4-18. Colleges in Broome County

Name	Address	Municipality	Replacement Cost	Backup Power
Ridley Lowel Business & Technical Institute		Binghamton (C)	TBD	TBD
Broome Community College		Dickinson (T)	TBD	TBD
Davis College		Johnson City (V)	TBD	TBD
Binghamton University		Vestal (T)/Binghamton (C)	TBD	TBD

Source: Broome County GIS

C City T Town

TBD To be determined

Village

Senior Care and Senior Living Facilities

Table 4-19 provides an inventory of senior facilities in Broome County. Figure 4-21 displays the distribution of these facilities.

Table 4-19. Senior Facilities in Broome County

			_	501/	- "" -	Backup
Name	Address	Municipality	Туре	RCV	Building Type	Power
Good Shepherd – Fairview Home	80 Fairview Avenue	Binghamton (C)	Nursing Home	TBD	TBD	TBD
River Mede Manor	159-163 Front Street	Binghamton (C)	Nursing Home	TBD	TBD	TBD
East Side Senior Center		Binghamton (C)	Senior Center	TBD	TBD	TBD
First Ward Senior Center		Binghamton (C)	Senior Center	TBD	TBD	TBD
Oak Street Senior Center		Binghamton (C)	Senior Center	TBD	TBD	TBD
North Shore Towers Senior Center		Binghamton (C)	Senior Center	TBD	TBD	TBD
Loyal D. Greenman		Binghamton (C)	Senior Center	TBD	TBD	TBD
Eastern Broome Senior Center		Colesville (T)	Senior Center	TBD	TBD	TBD
Conklin Senior Housing	1095 Conklin Road	Conklin (T)	Senior Center	\$1,740,580	Masonry/wood	Yes
Deposit Senior Center		Deposit (V)	Senior Center	TBD	TBD	TBD
Elizabeth Church Manor Nursing Home	863 Front Street	Dickinson (T)	Nursing Home	TBD	TBD	TBD
The Waters	Nantucket Drive	Endicott (V)	Nursing Home	TBD	TBD	TBD
Ideal Senior Living Center	601 HIGH AVENUE	Endicott (V)	Nursing Home	TBD	TBD	TBD
Susquehanna Nursing Home & Health Related Facility	282 Riverside Drive	Johnson City (V)	Nursing Home	TBD	TBD	TBD
Johnson City Senior Center	30 Brocton Street	Johnson City (V)	Senior Center	TBD	TBD	TBD
Stratmill Brook Apartments	104 Victoria Drive	Kirkwood (T)	Senior Center	\$1,132,076	Wood	No
Valley View Apartments	30 S. Woodhill Avenue	Kirkwood (T)	Senior Center	\$880,504	Wood	No
James G Johnston Memorial Nursing Home	285 Deyo Hill Road	Union (T)	Nursing Home	TBD	TBD	TBD
Broome West Senior Center	2801 Wayne Street	Union (T)	Senior Center	TBD	TBD	TBD
Good Shepherd Village	1606Farm To Market	Union (T)	Senior Housing/Nursing Home	TBD	TBD	TBD
Willow Point Nursing Home	3700 Old Vestal Road	Vestal (T)	Nursing Home	TBD	TBD	TBD
Vestal Senior Center		Vestal (T)	Senior Center	TBD	TBD	TBD
Northern Broome Senior Center		Whitney Point (V)	Senior Center	TBD	TBD	TBD
Good Shepherd Village	1606 Farm To Market Rd	Union(T)	Senior Housing/Nursing home	TBD	TBD	TBD

C = City

RCV = Replacement Cost Value

T = Town

TBD = To be determined

V = Village

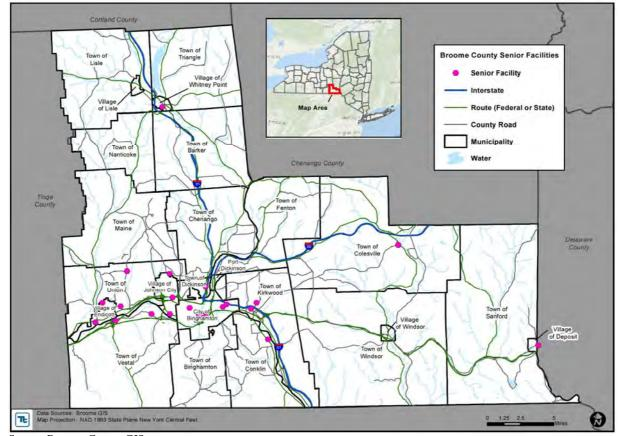


Figure 4-21. Senior Facilities in Broome County

Transportation Systems

This section presents available inventory data for roadways, airports, railways and other transportation systems for Broome County. Figure 4-22 shows regional transportation systems serving Broome County.

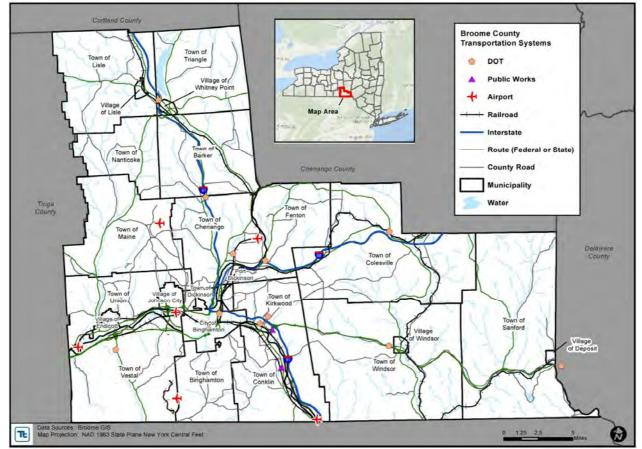


Figure 4-22. Transportation Facilities in Broome County

Highway, Roadways and Associated Systems

Travelers from the New York City area generally use Interstate 81, running through Kirkwood into Binghamton, to access Broome County from the south. Interstate 88, connecting Binghamton and Albany, runs along the eastern portion of Broome County. NYS Route 17 is a major expressway traversing east-west through the County. There are 508 bridges identified in the Broome County.

The Broome County's Department of Public Works is comprised of the following six divisions: Administration, Engineering, Building and Grounds, Security, Highway and Solid Waste Management. Through the combined efforts of these divisions, the County maintains 17 campuses; 343.24 centerline miles of roads and is responsible for maintaining county bridges.

Table 4-20 below lists the Department of Transportation facilities/offices located in Broome County. Table 4-21 below lists the Public Works facilities in Broome County.

Table 4-20. Transportation Facilities in Broome County

Name	Address	Municipality	Replacement Cost	Backup Power
DOT Facility	Govt. Plaza	Binghamton (C)	TBD	TBD
DOT Facility	Frederick St.	Binghamton (C)	TBD	TBD

Name	Address	Municipality	Replacement Cost	Backup Power
DOT Facility	Rt 11/I-81, Exit 7	Chenango (T)	TBD	TBD
DOT Facility	Rt. 79	Colesville (T)	TBD	TBD
DOT Facility	Rt. 10, Exit 84	Deposit (V)	TBD	TBD
DOT Facility	Rt. 369	Fenton (T)	TBD	TBD
DOT Facility	Barlow Road	Kirkwood (T)	TBD	Yes
DOT Facility	234 Colesville Road	Kirkwood (T)	TBD	Yes
DOT Facility	Rt. 11	Triangle (T)	TBD	TBD
DOT Facility	Rt. 26	Vestal (T)	TBD	TBD
DOT Facility	Co. Rd. 315	Windsor (T)	TBD	TBD
Broome County Highway Garage	47 Thomas St.	Chenango (C)	TBD	TBD

Source: Broome County GIS
C = City
T = Town

TBD = To be determined

Table 4-21. Public Works Facilities in Broome County

Name	Address	Municipality	Replacement Cost	Backup Power
Town of Conklin Highway Garage	240 Carlin Road	Conklin (T)	\$357,261	No
Town of Kirkwood Highway Garage	68 Crescent Drive	Kirkwood (T)	\$201,384	No

Source: Broome County GIS

Airports and Heliports

The Binghamton Regional/Edwin A. Link Field, also known as the Greater Binghamton Airport, is owned and operated by the Broome County Department of Aviation. The Greater Binghamton Airport is located eight miles north of the Binghamton metropolitan area. The Tri-Cities Airport, once a public airport, is now privately owned and managed by Goodwin Aviation. The Luke Airport, Chenango Bridge, and Kirkwood Airpark are privately owned airports in Broome County. Table 4-22 provides a list of airports in Broome County with the locations provided in Figure 4-22.

Table 4-22. Airports in Broome County

Name	Address	Municipality	Replacement Cost	Backup Power
Luke (Private)		Binghamton (C)	TBD	TBD
Binghamton Regional/Edwin A Link Field (Public)		Binghamton (C)	TBD	Yes
Chenango Bridge (Private)		Chenango (T)	TBD	TBD
Tri-Cities (Private)		Endi∞tt (V)	TBD	TBD
Kirkwood Airpark (Private)	2432 NYS Route 11	Kirkwood (T)	\$6,289	No
Wilson Memorial Hospital Helipad	55 Baldwin Street	Johnson City (V)	TBD	Yes

Source: Broome County GIS; Steering Committee

 $\begin{array}{cccc} C & = & City \\ T & = & Town \\ V & = & Village \end{array}$

Railway

There is approximately 120.6 miles of railroad in Broome County. This includes rail owned by Canadian Pacific Railway (St. Lawrence & Hudson Railway and Delaware and Hudson Railroad), New York Susquehanna and Western Railway (Conrail Railroad and Erie Lackawanna Railroad), Norfolk Southern Railway Co. (Conrail Railroad). Figure 4-22 shows the railroad located in Broome County as provided by Broome County GIS.

There are no ferry or light-rail systems in Broome County.

Public Transportation

The Broome County Government website indicates the Broome County Department of Transportation owns and operates a fixed-route transportation system that services Broome County. This public transportation system offers the following services: B.C. Transit Route Buses, B.C. Lift, B.C. Country, and Office-For-Aging (OFA) Mini-bus. The B.C. Transit Route Bus fixed-route system serves the City of Binghamton, Village of Johnson City, Village of Endicott and Town of Vestal. The B.C. Lift is a door-to-door bus service for individuals with disabilities in the urban areas of Broome County. The B.C. Country is a bus service that travels to the rural areas of Broome County and provides transportation to the more urban areas. B.C. Country's service area includes the Village of Whitney Point, Lisle, Kirkwood, Village of Deposit, Windsor, Maine, and certain locations in Chenango and Vestal. The OFA Mini-bus is a bus service for people 60 years of age and older that need to travel to the urban areas of Broome County. All B.C. Transit buses are wheel-chair accessible (http://ridebctransit.com/transit). In total, there are 793 bus stops throughout the County.

Lifeline Utility Systems

This section presents potable water, wastewater, and energy resource utility system data. Due to heightened security concerns, local utility lifeline data sufficient to complete the analysis have only partially been obtained.

Potable Water Supply

Table 4-23. Potable Water Facilities in Broome County

Water Sys	tem Name	Population Served	Primary Water Source Type	Capacity (GD)	Classification	Water System ID
Dandy Mini Mart #42 - Airport	Well #1	TBD	Well	TBD	В	NY0330011
Conklin Water System	Well #5	TBD	Well	1080000	TBD	
Conklin Water System	Well #6	TBD	Well	2160000	TBD	
Kirkwood Consolidated Wd #1	Well #1, Middle Well	TBD	Well	1440000	TBD	NY0311206
Kirkwood Consolidated Wd #1	Well #3, North Well	TBD	Well	2880000	TBD	NY0311206
Belden Park	Well #1	50				NY0319698
Belden Park	Well #2	50				NY0319698
Binghamton, City Of	Olmstead Well	47600		20000000		NY0301651
Binghamton, City Of	Susquehanna River Intake	47600		20000000		NY0301651
Blue Ridge Park	Creek Briar Patch Well (#2)	175		64000		NY0310322
Blue Ridge Park	Creek Road Well (#3)	175		64000		NY0310322
Brookside Elementary School	Well #1	550				NY0302531
Brookside Elementary School	Well #2	550				NY0302531
Brookside Estates	Well #1 (As Marked)	107		8600		NY0310334
Brookside Estates	Well #2 (As Marked)	107		8600		NY0310334
Castle Creek Estates	Well #1	235				NY0310321
Central Baptist Christian Academy	Church Well	300				NY0330081
Central Baptist Christian Academy	School Well	300				NY0330081
Chenango Consolidated Wd #1	Applewood Well	9200		2872800		NY0301653
Chenango Consolidated Wd #1	Chenango Heights Well	9200		2872800		NY0301653
Chenango Consolidated Wd #1	Maplewood Well	9200		2872800		NY0301653
Chenango Consolidated Wd #1	Northgate Well	9200		2872800		NY0301653
Chenango Consolidated Wd #1	Pennview Well	9200		2872800		NY0301653
Chenango Consolidated Wd #1	Route 12a Well	9200		2872800		NY0301653

Water System Name		Population Served	Primary Water Source Type	Capacity (GD)	Classification	Water System ID	
Chenango Consolidated Wd							
#1	Runacre Well	9200		2872800		NY0301653	
Clarence R. Weeks Elem. School	Well #1	365				NY0301387	
Conklin Water System	Well #5	2654		2131200		NY0301660	
Conklin Water System	Well #6	2654		2131200		NY0301660	
Country Court Mobile Home Park	Well #1	62		5000		NY0310349	
Country Manor Mhp	Well #1	47				NY0311100	
Creekside Village	Creek Site Well	50		15000		NY0310323	
D & G Apartments	Well #1	25		7200		NY0311253	
Deposit (V) Water Department	Well #1	2080		1200000		NY0301663	
Deposit (V) Water Department	Well #2	2080		1200000		NY0301663	
Deposit (V) Water Department	Well #4	2080		1200000		NY0301663	
Deposit (V) Water Department	Well #5	2080		1200000		NY0301663	
Dorchester Estates	North Well	87		8000		NY0310324	
Dorchester Estates	Pump House Well	87		8000		NY0310324	
Endicott Municipal Water Works	Well #28	45000		9050000		NY0301665	
Endicott Municipal Water Works	Well #32, Ranney	45000		9050000		NY0301665	
Endicott Municipal Water Works	Well #5	45000		9050000		NY0301665	
Fenton Mobile Estates	Bottom Well	175		16000		NY0310330	
Fenton Mobile Estates	Top Well	175		16000		NY0310330	
Fire Fox Court	New Well By Road	32		2600		NY0320784	
Fire Fox Court	Old Well	32		2600		NY0320784	
Forest Green Manor Park	Well #1	57		4000		NY0310355	
Forest Manor Res. Development	Lot #18 Well	277		21800		NY0310360	
Forest Manor Res. Development	Shop Well	277		21800		NY0310360	
Forestview Mobile Home Park	Old Laundry Well	125		12500		NY0310332	
Forestview Mobile Home Park	Upper Well #1	125		12500		NY0310332	
Forestview Mobile Home Park	Upper Well #2	125		12500		NY0310332	

Water System Name		Population Served	Primary Water Source Type	Capacity (GD)	Classification	Water System ID
Glenview Apartments - Lower	Building #1 Well	164				NY0311321
Glenview Apartments - Lower	Building #2 Well #2a	164				NY0311321
Glenview Apartments - Lower	Building #3 Well	164				NY0311321
Glenview Apartments - Lower	Building #4 Well	164				NY0311321
Glenview Apartments - Lower	Building #5 Well	164				NY0311321
Glenview Apartments - Upper	Building #1 Well	25		28800		NY0322275
Glenview Apartments - Upper	Building #2 Well	25		28800		NY0322275
Harpursville Jr Sr Hs / Olmstead	Well #1	1456		10000		NY0302532
Headstart - Harpursville	Well #1	40				NY0330072
Headstart - Union	Well #1	100				NY0330034
Heaths Trailer Park	Lower Lots Well	92		11000		NY0310336
Heaths Trailer Park	Upper Lots Well	92		11000		NY0310336
Hickory Ridge Trailer Park	Well #1	50		4000		NY0310337
Hillcrest Wd #1	Well #1	2100		2088000		NY0301667
Hillcrest Wd #1	Well #2	2100		2088000		NY0301667
Hillcrest Wd #1	Well #3	2100		2088000		NY0301667
Hillside Mobile Home Park - Broome Co.	Well Inside Well House	55		3600		NY0310366
Hillside Mobile Home Park - Broome Co.	Well On Hill	55		3600		NY0310366
Hillside Mobile Home Park - Broome Co.	Well Outside Well House #1	55		3600		NY0310366
Hillside Mobile Home Park - Broome Co.	Well Outside Well House #2	55		3600		NY0310366
Johnson City Water Works	Well #2, South Of Plant	16578		13000000		NY0301668
Johnson City Water Works	Well #3, North Of Plant	16578		13000000		NY0301668
Johnson City Water Works	Well #5, Fifth Street	16578		13000000		NY0301668
Johnson City Water Works	Well #6, Bums Street	16578		13000000		NY0301668
Johnson City Water Works	Well #7, North Broad St.	16578		13000000		NY0301668
Kirkwood Consolidated Wd #1	Well #1, Middle Well	2600		4320000		NY0311206
Kirkwood Consolidated Wd #1	Well #2, South Well	2600		4320000		NY0311206
Kirkwood Consolidated Wd #1	Well #3, North Well	2600		4320000		NY0311206
Lees Mobile Home Park	Well #1	60				NY0310328

Water System Name		Population Served	Primary Water Source Type	Capacity (GD)	Classification	Water System ID
Lisle Village	Well #1	361		600000		NY0301671
Maine Memorial School	Well #1	490				NY0311689
Maine Memorial School	Well #2	490				NY0311689
Manns Mobile Community	Well #1	60		4800		NY0310340
Manns Mobile Community	Well #2	60		4800		NY0310340
Marion Manor Apartments	Well #1	30		3500		NY0320887
Meadowbrook Mhp	Pump House #2, Well #1	140		21600		NY0320782
Meadowbrook Mhp	Pump House #2, Well #2	140		21600		NY0320782
Meadowbrook Mhp	Pump House #2, Well #3	140		21600		NY0320782
Meadowood Mhp	Well Behind Pump House	232		29400		NY0310326
Meadowood Mhp	Well Closest To Pump House	232		29400		NY0310326
Mount Mobile Home Community	Well #2 (Well Outside House)	50		4200		NY0310344
Mount Mobile Home Community Mountain View Mobile Home	Well #3 (New Well)	50		4200		NY0310344
Park - Fenton	End Of Driveway Well	122		10000		NY0310756
Mountain View Mobile Home Park - Fenton	Newest Well In Middle	122		10000		NY0310756
Mountain View Mobile Home Park - Fenton	Old Well	122		10000		NY0310756
Nanticoke Creek (Maine)	Bam Site Well	170		14400		NY0310339
Nanticoke Creek (Maine)	Creek Street Well	170		14400		NY0310339
Nanticoke Creek (Nanticoke)	Main Street Well	225				NY0310651
Nanticoke Creek (Nanticoke)	North Well	225				NY0310651
Nanticoke Creek (Nanticoke)	South Well #2	225				NY0310651
Norma Gardens Apartments	Well #1	48		28800		NY0330071
Norma Gardens Apartments	Well #2	48		28800		NY0330071
Nowlan Ridge Mobile Home Court	Left Of Hill Pump Pit Well	125		8000		NY0310341
Nowlan Ridge Mobile Home Court	Lower Road Pump House Well	125		8000		NY0310341
Nowlan Ridge Mobile Home Court	Right Of Hill Pump Pit Well	125		8000		NY0310341
Oakwoods Mobile Home Park	House Well	187				NY0310329

Water System Name		Population Served	Primary Water Source Type	Capacity (GD)	Classification	Water System ID
Oakwoods Mobile Home Park	South Well #1	187				NY0310329
Oakwoods Mobile Home Park	Woods Well #1	187				NY0310329
Oakwoods Mobile Home Park	Woods Well #2	187				NY0310329
Occanum Falls Court	Well #1	45		3400		NY0310346
Ocean Steel Corporation	Well #1	90				NY0322867
Pleasant Valley Mobile Home Park	Well #1	58				NY0319670
Pride Park	Well By Lot #1	247		19800		NY0311101
Pride Park	Well In Middle Of Road	247		19800		NY0311101
Quilty Hill Mobile Home Park	Comer Well	45		4000		NY0310354
Quilty Hill Mobile Home Park	Well Next To Pump House	45		4000		NY0310354
Ridgewood Mhp	Pump House #2, Well #1	32		18720		NY0320783
Ridgewood Mhp	Pump House #2, Well #2	32		18720		NY0320783
Riverside Mobile Home Court	Well #1	50				NY0311098
Shady Maple Trailer Park	Well In Well House	72		6000		NY0310351
Shady Maple Trailer Park	Well On Hill	72		6000		NY0310351
Shady Rest Mobile Home Park	Well #1	110		8800		NY0310345
Tuscarora Mobile Village	Pump House Well	75		6800		NY0310353
Tuscarora Mobile Village	Well On Hill	75		6800		NY0310353
Virginia City Mobile Home Court	Pump House Well	337		27000		NY0310356
Virginia City Mobile Home Court	Well In Woods	337		27000		NY0310356
Westcode, Inc.	Well #1	50				NY0330079
Whispering Pines Mhp	Well #1	100		7000		NY0310358
Whitney Point Village	Well Pw-1	1054		504000		NY0301683
Whitney Point Village	Well Pw-2	1054		504000		NY0301683
Whitney Point Village	Well Pw-3	1054		504000		NY0301683
Whitney Point Village	Whitney Acres Well #2	1054		504000		NY0301683
Whitney Point Village	Whitney Acres Well #3	1054		504000		NY0301683
Whitney Point Village	Whitney Acres Well #4	1054		504000		NY0301683
Whitney Point Village	Whitney Acres Well #5	1054		504000		NY0301683
Windsor, Village Of	Well #1, Behind Garage	1051		489600		NY0301684

Water System Name		Population Served	Primary Water Source Type	Capacity (GD)	Classification	Water System ID
Windsor, Village Of	Well #2, Across Creek	1051		489600		NY0301684
Wooded Estates Mobile Home Court	Lot #73 Well (Well #6)	192		28800		NY0310320
Wooded Estates Mobile Home Court	Well #1	192		28800		NY0310320
Wooded Estates Mobile Home Court	Well #2	192		28800		NY0310320
Wooded Estates Mobile Home Court	Well #3	192		28800		NY0310320
Wooded Estates Mobile Home Court	Well #4	192		28800		NY0310320
Wooded Estates Mobile Home Court	Well #5	192		28800		NY0310320

Source:

Borough City Town

TBD = To be determined

Wastewater Facilities

Figure 4-23 shows the locations of sewer service areas, treatment plants and pump stations in Broome County which are summarized in Table 4-24 and Table 4-25 below.

Cortland County **Broome County Sewer Districts** Sewer District Pump Station Binghamton Johnson City Service Area ■ Waste Water Facility Town of Triangle Northgate Service Area - Interstate Oquaga Lake Sewer District Village of Route (Federal or State) Parkwood Sewer District Chenango County Pennyiew Sewer District 10 County Road Pine Valley Sewer District 1 Municipality Pine Valley Sewer District 2 Water Porter Hollow Sewer District Town of Village of Deposit Nanticoke ■ Village of Endicott Service Area Tioga County Delaware Town of County Colesville Sanford Village of Deposit Town of Windsor Data Sources: Broome GIS Map Projection: NAD 1983 State Plane New York Central Feet

Figure 4-23. Sewer Districts in Broome County

Source: Broome County GIS

Table 4-24. Sewer Plants in Broome County

Name	Municipality	Owner	Operator	RCV	Backup Power
Parkwood Sewer District WWTP	Binghamton (T)	Parkwood Sewer District	Town of Binghamton	TBD	TBD
Pennview Sewer District 10 WWTP	Chenango (T)	Pennview Sewer District 10	Town of Chenango	TBD	TBD
Northgate WWTP	Chenango (T)	Chenango Sewer Districts 1 - 9	Town of Chenango	TBD	TBD
Village of Deposit WWTP	Deposit (V)	Village of Deposit	Village of Deposit	TBD	TBD
Village of Endicott WWTP	Endicott (V)	Village of Endicott	Village of Endicott	TBD	TBD
Porter Hollow Road Sewer District WWTP	Fenton (T)	Porter Hollow Road Sewer District	Town of Fenton	TBD	TBD
Oquaga Lake WWTP	Sanford (T)	Town of Sanford	Town of Sanford	TBD	TBD
Binghamton-Johnson City Sewage Board WWTP	Vestal (T)	City of Binghamton & Village of Johnson City	Joint Sewage Board	TBD	TBD
Pine Valley Sewer District 1 WWTP	Windsor (T)	Pine Valley Sewer District 1	Contract Operator	TBD	TBD
Pine Valley Sewer District 2 WWTP	Windsor (T)	Pine Valley Sewer District 2	Contract Operator	TBD	TBD

C

City
Replacement Cost Value
Town RCV =

Village

Table 4-25. Sewer Pump/Lift Stations in Broome County

Name	WWTP	Municipality	RCV	Backup Power
Days End (1)		Chenango (T)	TBD	TBD
O'Sheas (3)		Chenango (T)	TBD	TBD
Instant Oil (4)		Chenango (T)	TBD	TBD
Northgate (5)		Chenango (T)	TBD	TBD
Chenango (6)		Chenango (T)	TBD	TBD
Carmichael (7)		Chenango (T)	TBD	TBD
Bishop Rd (8)		Chenango (T)	TBD	TBD
Woodland Dr (9)		Chenango (T)	TBD	TBD
Route 12A (10)		Chenango (T)	TBD	TBD
Methodist Churd (11)		Chenango (T)	TBD	TBD
Wisconsin Dr (12)		Chenango (T)	TBD	TBD
Whitcomb Dr (13)		Chenango (T)	TBD	TBD
Fox Lane (14)		Chenango (T)	TBD	TBD

Name	WWTP	Municipality	RCV	Backup Power
Clarendon Dr (15)		Chenango (T)	TBD	TBD
Poplar Hill Rd (16)		Chenango (T)	TBD	TBD
Prentice Rd (17)		Chenango (T)	TBD	TBD
Route 12 (18)		Chenango (T)	TBD	TBD
Broad St (19)		Chenango (T)	TBD	TBD
Frederick St.		Binghamton (C)	TBD	TBD
Elm St.		Binghamton (C)	TBD	TBD
Stokes Ave.		Binghamton (C)	TBD	TBD
Cheri Lindsey		Binghamton (C)	TBD	TBD
Olmstead St.		Binghamton (C)	TBD	TBD
Glenwood Underpass		Binghamton (C)	TBD	TBD
Emma St. Underpass		Binghamton (C)	TBD	TBD
Brandywine Ave. Underpass		Binghamton (C)	TBD	TBD
Robinson St. Underpass		Binghamton (C)	TBD	TBD
Troutbrook		Binghamton (C)	TBD	TBD
South McDonald		Binghamton (C)	TBD	TBD
Brandywine St.		Binghamton (C)	TBD	TBD
Jackson St.		Binghamton (C)	TBD	TBD
Rush Ave.		Binghamton (C)	TBD	TBD
Charles St.		Binghamton (C)	TBD	TBD
Laurel Ave.		Binghamton (C)	TBD	TBD
Valley St.		Binghamton (C)	TBD	TBD
Tompkins St.		Binghamton (C)	TBD	TBD
Jarvis St. Underpass		Binghamton (C)	TBD	TBD
Delavan Ave.		Binghamton (C)	TBD	TBD
Front Street Pump Station	Binghamton Johnson City WWTP	Binghamton (C)	TBD	Yes
Penn Ave Pump Station	Binghamton Johnson City WWTP	Binghamton (C)	TBD	Yes
Lake Ave Pump Station	Binghamton Johnson City WWTP	Binghamton (C)	TBD	Yes
Bevier St Pump Station	Binghamton Johnson City WWTP	Binghamton (C)	TBD	TBD
Conklin Pump Station 1	Binghamton Johnson City WWTP	Conklin (T)	\$6,616	Yes
Conklin Pump Station 2	Binghamton Johnson City WWTP	Conklin (T)	TBD	Yes
Conklin Pump Station 3	Binghamton Johnson City WWTP	Conklin (T)	\$6,135	Yes

N.			DOV	Backup
Name Capillia Duma Station 4	WWTP	Municipality	RCV	Power
Conklin Pump Station 4	Binghamton Johnson City WWTP	Conklin (T)	TBD	Yes
Conklin Pump Station 5 (Miller Street Pump Station)	Binghamton Johnson City WWTP	Conklin (T)	TBD	No
Sunrise Terrace Pump Station	Binghamton Johnson City WWTP	Dickinson (T)	TBD	TBD
Valley Plaza Pump Station	Binghamton Johnson City WWTP	Johnson City (V)	TBD	TBD
Oakdale Road Pump Station	Binghamton Johnson City WWTP	Johnson City (V)	TBD	TBD
Kirkwood Main Pump Station	Binghamton Johnson City WWTP	Kirkwood (T)	TBD	Yes
Francis Street Pump Station	Binghamton Johnson City WWTP	Kirkwood (T)	TBD	No
High Street Pump Station	Binghamton Johnson City WWTP	Kirkwood (T)	TBD	No
Kirkwood Avenue Pump Station	Binghamton Johnson City WWTP	Kirkwood (T)	TBD	No
Route 11 Pump Station	Binghamton Johnson City WWTP	Kirkwood (T)	TBD	No
Industrial Park #1 Pump Station	Binghamton Johnson City WWTP	Kirkwood (T)	TBD	No
Industrial Park #2 Pump Station	Binghamton Johnson City WWTP	Kirkwood (T)	TBD	No
Corporate Drive Pump Station	Binghamton Johnson City WWTP	Kirkwood (T)	TBD	No
Stratmill Road Pump Station	Binghamton Johnson City WWTP	Kirkwood (T)	TBD	No
Wayne Ave Pump Station	Binghamton Johnson City WWTP	Port Dickinson (V)	TBD	TBD
Argonne Ave Pump Station	Endicott WWTP	Union (T)	TBD	TBD
Watson Blvd Pump Station	Binghamton Johnson City WWTP	Union (T)	TBD	TBD
Reynolds Road Pump Station	Binghamton Johnson City WWTP	Union (T)	TBD	TBD
Myrtle Street Pump Station	Binghamton Johnson City WWTP	Vestal (T)	TBD	TBD
Pump Station	Binghamton Johnson City WWTP	Vestal (T)	TBD	TBD
Campus Drive Pump Station	Binghamton Johnson City WWTP	Vestal (T)	TBD	TBD
Stage Road Pump Station	Binghamton Johnson City WWTP	Vestal (T)	TBD	TBD
District 5 Pump Station	Binghamton Johnson City WWTP	Vestal (T)	TBD	TBD
River Road Pump Station	Binghamton Johnson City WWTP	Vestal (T)	TBD	TBD
Third Avenue Pump Station	Binghamton Johnson City WWTP	Vestal (T)	TBD	TBD
Midas Pump Station	Binghamton Johnson City WWTP	Vestal (T)	TBD	TBD
African Road Pump Station	Binghamton Johnson City WWTP	Vestal (T)	TBD	TBD
Sycamore Road Pump Station	Binghamton Johnson City WWTP	Vestal (T)	TBD	TBD
Castle Gardens Pump Station	Endicott WWTP	Vestal (T)	TBD	TBD
Circle Drive Pump Station	Binghamton Johnson City WWTP	Vestal (T)	TBD	TBD
Cameron Lane Pump Station	Binghamton Johnson City WWTP	Vestal (T)	TBD	TBD

C = City

R = Replacement Cost Value

 $\begin{array}{ccc} T & = & Town \\ V & = & Village \end{array}$

WWTP = Wastewater Treatment Plant

Note: There are two closed power plants: AES Westover (Old Gowdy Station) and Co-Gen (old Anatech site)

Energy Resources

Electric Service in Broome County is provided by NYSEG. The BC GIS data indicates Millennium pipeline running east-west across the central portion of Broome County. Table 4-26 identifies electric and gas facilities in Broome County, as compiled in the critical facility database developed for this plan update.

Communication Resources

According to the original Plan inventory, there are 82 communication towers located in Broome County as well as other communication resources. Table 4-26 below summarizes these resources as compiled in the critical facility database developed for this plan update.

Table 4-26. Communication Facilities in Broome County

Name	Address	Municipality	Description	Pop. Served	Replacement Cost	Back Up Power (Y/N)
WBGH-CA CH 8		Binghamton	TV stations or transmitters	TBD	\$118,000.00 (1)	TBD
WBGH-CA CH 20		Binghamton	TV stations or transmitters	TBD	\$118,000.00 (1)	TBD
WBNG-TV CH 12		Binghamton	TV stations or transmitters	TBD	\$118,000.00 (1)	TBD
WIVT CH 34		Binghamton	TV stations or transmitters	TBD	\$118,000.00 (1)	TBD
WICZ-TV CH 40		Binghamton	TV stations or transmitters	TBD	\$118,000.00 (1)	TBD
WSKG-TV CH 46		Binghamton	TV stations or transmitters	TBD	\$118,000.00 (1)	TBD
WKOP 1360		Binghamton	AM or FM radio stations or transmitters	TBD	\$118,000.00 (1)	TBD
WENE 1430		Endicott	AM or FM radio stations or transmitters	TBD	\$118,000.00 (1)	TBD
WINR 680		Binghamton	AM or FM radio stations or transmitters	TBD	\$118,000.00 (1)	TBD
WNBF 1290		Binghamton	AM or FM radio stations or transmitters	TBD	\$118,000.00 (1)	TBD
WIFF CH 211		Binghamton	AM or FM radio stations or transmitters	TBD	\$118,000.00 (1)	TBD

Name	Address	Municipality	Description	Pop. Served	Replacement Cost	Back Up Power (Y/N)
WYOS CH 281		Chenango Bridge	AM or FM radio stations or transmitters	TBD	\$118,000.00 (1)	TBD
WAAL CH 256		Binghamton	AM or FM radio stations or transmitters	TBD	\$118,000.00 (1)	TBD
WMXW CH 277		Vestal	AM or FM radio stations or transmitters	TBD	\$118,000.00 (1)	TBD
WMRV-FM CH 289		Endicott	AM or FM radio stations or transmitters	TBD	\$118,000.00 (1)	TBD
WCDW CH 263		Conklin	AM or FM radio stations or transmitters	TBD	\$118,000.00 (1)	TBD
WIYN CH 234		Deposit	AM or FM radio stations or transmitters	TBD	\$118,000.00 (1)	TBD
WBBI CH 298		Endwell	AM or FM radio stations or transmitters	TBD	\$118,000.00 (1)	TBD
WKGB-FM CH 223		Conklin	AM or FM radio stations or transmitters	TBD	\$118,000.00 (1)	TBD
WHRW CH 213		Binghamton	AM or FM radio stations or transmitters	TBD	\$118,000.00 (1)	TBD
WLTB CH 269		Johnson City	AM or FM radio stations or transmitters	TBD	\$118,000.00 (1)	TBD
WHWK CH 251		Binghamton	AM or FM radio stations or transmitters	TBD	\$118,000.00 (1)	TBD
WHWK CH 251		Binghamton	AM or FM radio stations or transmitters	TBD	\$118,000.00 (1)	TBD
WSKG-FM CH 207		Binghamton	AM or FM radio stations or transmitters	TBD	\$118,000.00 (1)	TBD
WSQX-FM CH 218		Binghamton	AM or FM radio stations or transmitters	TBD	\$118,000.00 (1)	TBD
Tower		Barker	Tower	TBD	TBD	TBD
Tower	Johnson Creek Road	Barker	Tower	TBD	TBD	TBD
Tower	1935 Quaker Road	Barker	Tower	TBD	TBD	TBD
Tower	3000 Ingraham Hill Road	Binghamton	Tower	TBD	TBD	TBD
Building with tower	38 Hawley Street	Binghamton	Building with tower	TBD	TBD	TBD
3 Antenna Tower Array	Carmen Road	Binghamton	3 Antenna Tower Array	TBD	TBD	TBD
Tower	121 Ingraham Hill Road	Binghamton	Tower	TBD	TBD	TBD

Name	Address	Municipality	Description	Pop. Served	Replacement Cost	Back Up Power (Y/N)
Tower	Ingram Hill 3.2 KM S	Binghamton	Tower	TBD	TBD	TBD
Tower	Beecher Hill Road	Binghamton	Tower	TBD	TBD	TBD
Tower	Ridge Road Ely Park	Binghamton	Tower	TBD	TBD	TBD
Tower	Ingram Hill Road	Binghamton	Tower	TBD	TBD	TBD
Tower	203 Ingram Hill Road	Binghamton	Tower	TBD	TBD	TBD
Hawkins Tower	116 Hawkins Hill Rd	Fenton (T)	Tower	TBD	TBD	TBD
Tuscarora Tower	238 Earl Bosket Rd	Sanford (T)	Tower	TBD	TBD	TBD
Union Tower	375 Twist Run Rd	Union (T)	Tower	TBD	TBD	TBD
Airport Tower	2488 Airport Rd.	Maine (T)	Tower	TBD	TBD	TBD
Ely Park Tower	67 Ridge Rd	Binghamton (C)	Tower	TBD	TBD	TBD
Round Top Tower	1 Round Top park st.	Endicott (V)	Tower	TBD	TBD	TBD
Old State Tower	294 Old State Rd	Kirkwood (T)	Tower	TBD	TBD	TBD
Pease Hill Tower	146 Pease Hill Rd.	Barker (T)	Tower	TBD	TBD	TBD
Binghamton University (Library Tower and Admin Tower)	4400 Vestal Parkway East	Vestal (T)	Tower	TBD	TBD	TBD
State Office Building Tower	44 Hawley Street	Binghamton (C)	Tower	TBD	TBD	TBD
Building	64 Henry Street	Binghamton	Building	TBD	TBD	TBD
3 Antenna Tower Array	Carmen Road	Binghamton	3 Antenna Tower Array	TBD	TBD	TBD
3 Antenna Tower Array	Carmen Road	Binghamton	3 Antenna Tower Array	TBD	TBD	TBD
Tower	Ingram Hill 5.5 KM SW	Binghamton	Tower	TBD	TBD	TBD
Tower	Ingram Hill Road	Binghamton	Tower	TBD	TBD	TBD
3 Antenna Tower Array	North of Carmen Road	Binghamton	3 Antenna Tower Array	TBD	TBD	TBD
3 Antenna Tower Array	North of Carmen Road	Binghamton	3 Antenna Tower Array	TBD	TBD	TBD
3 Antenna Tower Array	North of Carmen Road	Binghamton	3 Antenna Tower Array	TBD	TBD	TBD
Tower	3000 Ingraham Hill Road	Binghamton	Tower	TBD	TBD	TBD

Name	Address	Municipality	Description	Pop. Served	Replacement Cost	Back Up Power (Y/N)
Tower	Ingraham Hill Road, Town of Binghamton, N	Binghamton	Tower	TBD	TBD	TBD
Tower	Ingram Hill 5.5 KM SW	Binghamton	Tower	TBD	TBD	TBD
Tower	Ingram Hill 5.5 KM SW	Binghamton	Tower	TBD	TBD	TBD
Tower	599 Ostrander Road	Windsor	Tower	TBD	TBD	TBD
CL	311 Industrial Park Drive	Kirkwood	CL	TBD	TBD	TBD
Tower	555 King Street	Whitney Point	Tower	TBD	TBD	TBD
Tower	Pease Hill Road	Whitney Point	Tower	TBD	TBD	TBD
Tower	2.2 Miles NE of Whitney Point	Whitney Point	Tower	TBD	TBD	TBD
Tower	Brookside Drive	Whitney Point	Tower	TBD	TBD	TBD
CL	231 Nabinger Hill Road	Harpursville	CL	TBD	TBD	TBD
Tower	919 Oquaga Lake Road	Sanford	Tower	TBD	TBD	TBD
Tower	328 Skye Island Drive	Endicott ,NY	Tower	TBD	TBD	TBD
Tower	1190 Robinson Hill Road	Johnson City	Tower	TBD	TBD	TBD
Tower	18 Lovejoy Road	Harursville	Tower	TBD	TBD	TBD
Tower	.73 miles, 143 Degrees from SR-29 and I-1	Conklin	Tower	TBD	TBD	TBD
Tower	8 John Smith Road	Chenango	Tower	TBD	TBD	TBD
CL	8 John Smith Road	Chenango	CL	TBD	TBD	TBD
CL	8 John Smith Road	Chenango	CL	TBD	TBD	TBD
5 Antenna Tower Array	TWR 2 - Pierce Hill Road	Vestal	5 Antenna Tower Array	TBD	TBD	TBD
5 Antenna Tower Array	TWR- 1 Pierce Hill Road	Vestal	5 Antenna Tower Array	TBD	TBD	TBD
5 Antenna Tower Array	TWR- 3 Pierce Hill Road	Vestal	5 Antenna Tower Array	TBD	TBD	TBD
5 Antenna Tower Array	TWR- 5 Pierce Hill Road	Vestal	5 Antenna Tower Array	TBD	TBD	TBD
5 Antenna Tower Array	TWR- 4 Pierce Hill Road	Vestal	5 Antenna Tower Array	TBD	TBD	TBD
Building	4400 Vestal Parkway East	Vestal	Building	TBD	TBD	TBD

Name	Address	Municipality	Description	Pop. Served	Replacement Cost	Back Up Power (Y/N)
Tower	908 Echo Road	Vestal	Tower	TBD	TBD	TBD
CL		Union	CL	TBD	TBD	TBD
CL	190 Cresson Hill Road	Windsor	CL	TBD	TBD	TBD
CL	85 Savitch Road	Chenango	CL	TBD	TBD	TBD
CL	908 Echo Road	Vestal	CL	TBD	TBD	TBD
CL	672 Hyde Street	Whitney Point	CL	TBD	TBD	TBD
CL	160 Windy Hill Road	Binghamton	CL	TBD	TBD	TBD
CL	255 Killawog Hill Road	Lisle	CL	TBD	TBD	TBD
CL	255 Killawog Hill Road	Lisle	CL	TBD	TBD	TBD
CL	28 Windy Hill Road	Binghamton	CL	TBD	TBD	TBD
CL	50 Fuller Road	Kirkwood	CL	TBD	TBD	TBD
CL	139 Tennent Road	Sanford	CL	TBD	TBD	TBD
Tower	12 Jackson Heights	Barker	Tower	TBD	TBD	TBD
Tower	20 Hawley Street	Binghamton	Tower	TBD	TBD	TBD
Tower	18 Link Drive	Kirkwood	Tower	TBD	TBD	TBD
Tower	101 Murray Hill Road	Vestal	Tower	TBD	TBD	TBD
Tower	257 Old State Road	Kirkwood	Tower	TBD	TBD	TBD
Tower	124 Brown Street	Johnson City	Tower	TBD	TBD	TBD
Tower	601 Harry L Drive	Johnson City	Tower	TBD	TBD	TBD
Tower	2710 Watson Blvd	Endwell	Tower	TBD	TBD	TBD
Tower	45 Walling Road	Harpursville	Tower	TBD	TBD	TBD
Tower	8 Dawes Road	Johnson City	Tower	TBD	TBD	TBD
Tower	59 McNair Road	Windsor	Tower	TBD	TBD	TBD
Tower	155 Scherder Road	Newark Valley	Tower	TBD	TBD	TBD
Tower	435 Glenwood Road	Binghamton	Tower	TBD	TBD	TBD
Tower	19 Chenango Street	Binghamton	Tower	TBD	TBD	TBD
Tower	141 Foster Road	Vestal	Tower	TBD	TBD	TBD
Tower	3942 Gates Road	Vestal	Tower	TBD	TBD	TBD
Building with tower	38 Front Street	Binghamton	Building with tower	TBD	TBD	TBD

Name	Address	Municipality	Description	Pop. Served	Replacement Cost	Back Up Power (Y/N)
Tower	257 Old State Road	Kirkwood	Tower	TBD	TBD	TBD
Tower	Windy Hill Road	Kirkwood	Tower	TBD	TBD	TBD
Tower	Windy Hill Road	Kirkwood	Tower	TBD	TBD	TBD
Tower	Windy Hill Road	Kirkwood	Tower	TBD	TBD	TBD
3 Antenna Tower Array	Ingraham Hill Road	Binghamton	3 Antenna Tower Array	TBD	TBD	TBD
Tower	1317 Holly Hill Road	Vestal	Tower	TBD	TBD	TBD

Source: 2006 Plan

High-Potential Loss Facilities

High-potential loss facilities include dams, levees, nuclear power plants, military installations and hazardous materials (HAZMAT) facilities. No nuclear power plants or military installations were identified in the Broome County. Dams and levees are discussed below.

Dams

There are 41 dams in Broome County as illustrated on Figure 4-24. Twenty-one dams are considered Hazard Category C "high-hazard" dams and require Emergency Action Plans (EAPs). Further information on dams in Broome County can be found in Section 5.4.1, flood hazard profile.

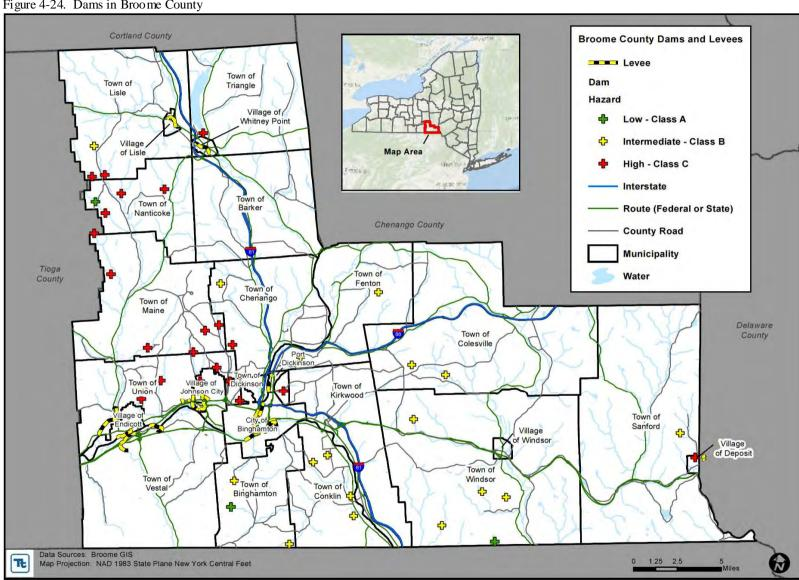


Figure 4-24. Dams in Broome County

Source: Broome County GIS

Table 4-27. Dams in Broome County

	Dans in Broome Con		Nearest Population	Distance to NP	Dam		Year Comp		Downst ream	Emerg. Plan	Last
Name	Municipality	River	(NP)	(miles)	Type	Purpose	leted	Owner	Hazard	(Y/N)	Inspected
Tiona Road	Newark Valley (T), Tioga Co.	Nanticoke	Myers Road	0.7 miles	Earth	Flood Control & SWM	1970	Broome County	С	Yes	April 2012 - annually
Trout Brook	Binghamton (C)	Trout Brook	NYS Route 17	0.4 miles	Earth	Flood Control & SWM	1966	Broome County	С	Yes	April 2012 - annually
Aqua Terra Park	Binghamton (T)	Little Snake			Earth	Recreati on	1952	Broome County	А	No	June 1976
Dimmock Hill	Chenango (T)	Little Choconut	Aitchison Road	0.2 miles	Earth	Flood Control & SWM	1968	Broome County	С	Yes	April 2012 - annually
Cole Park	Colesville (T)	Still Creek			Earth	Recreati on	1973	Broome County	В	No	August 2011
Palmers Pond	Deposit (V)	Butler Brook	Pine Street	0.1 miles	Earth	Flood Control & SWM	1982	Broome County	С	Yes	April 2012 - annually
Lower Airport - Savin	Dickinson (T)	Little Choconut	Airport Road	0.1 miles	Earth	Flood Control & SWM	1973	Broome County	С	Yes	April 2012 - annually
Brandywine	Dickinson (T)	Brandywine	NYS Route 7	0.7 miles	Earth	Flood Control & SWM	1995	Broome County	С	Yes	April 2012 - annually
Finch Hollow 1 Overbrook	Johnson City (V)	Little Choconut	Overbrook Road	0.1 miles	Earth	Flood Control & SWM	1973	Broome County	С	Yes	April 2012 - annually
Nanticoke Lake	Lisle (T)	Nanticoke			Earth	Recreati on	1970	DEC	В		June 2007
Caldwell West	Lisle (T)	Nanticoke	Caldwell Hill Road	0.5 miles	Earth	Flood Control & SWM	1965	Broome County	С	Yes	April 2012 - annually
Caldwell East	Lisle (T)	Nanticoke	Cherry Hill Road	3.2 miles	Earth	Flood Control & SWM	1967	Broome County	С	Yes	April 2012 - annually
Bailey Hollow	Maine (T)	Nanticoke	Nanticoke Road	2.2 miles	Earth	Flood Control & SWM	1981	Broome County	С	Yes	April 2012 - annually
Bradley Creek	Maine (T)	Nanticoke	Harrington Road	0.4 miles	Earth	Flood Control & SWM	1967	Broome County	С	Yes	April 2012 - annually
Upper Stella	Maine (T)	Little Choconut	Upper Stella Ireland Road	0.8 miles	Earth	Flood Control & SWM	1968	Broome County	С	Yes	April 2012 - annually

Name	Municipality	River	Nearest Population (NP)	Distance to NP (miles)	Dam Type	Purpose	Year Comp leted	Owner	Downst ream Hazard	Emerg. Plan (Y/N)	Last Inspected
Upper Airport	Maine (T)	Little Choconut	Bartell Road	1.1 miles	Earth	Flood Control & SWM	1968	Broome County	С	Yes	April 2012 - annually
Finch Hollow	Maine (T)	Trib to Susquhanna	Town Line Road	0.2 miles	Earth	Flood Control & SWM	1969	Broome County	С	Yes	April 2012 - annually
Roats	Nanticoke (T)	Nanticoke	Cherry Hill Road	1.7 miles	Earth	Flood Control & SWM	1967	Broome County	С	Yes	April 2012 - annually
Barnes	Nanticoke (T)	Nanticoke	NYS Route 26	0.3 miles	Earth	Flood Control & SWM	1979	Broome County	С	Yes	April 2012 - annually
Howland Hill Road	Nanticoke (T)	Nanticoke	Howland Hill Road	0.2 miles	Earth	Flood Control & SWM	1970	Broome County	С	Yes	April 2012 - annually
Greenwood Park	Nanticoke (T)	Nanticoke			Earth	Recreato n	1964	Broome County	А	No	May 2000
Whitney Point Dam	Triangle (T)	Otselic River			Earth/Co ncrete	Flood Control, SWM & recreatio	1942	USACOE	С		June 2006
East Maine Road	Union (T)	Little Choconut	East Maine Road	0.5 miles	Earth	Flood Control & SWM	1968	Broome County	С	Yes	April 2012 - annually
Strubble Road	Union (T)	Patterson	Strubell Road	0.0 miles	Earth	Flood Control & SWM	1966	Broome County	С	Yes	April 2012 - annually
Taft Avenue	Union (T)	Brixius	Pine Street	0.4 miles	Earth	Flood Control & SWM	1973	Broome County	С	Yes	April 2012 - annually
Hawkins Pond	Windsor (T)	Denton			Earth	Recreati on	1976	Broome County	А	No	June 2010
Fendick Dam	Town of Chenango	Brooks	Swift Road	0.1 miles	Earth	Recreati			В		02-1983
Bylow Wildlife Dam	Fenton (T)	Ballyhack	Jenkins Road	0.2 miles	Earth	Recreati on and Other	1966		В		06-2007
Ben Daniels Dam	Fenton (T)	None Listed	Crocker Hill Road	0.2 miles	Earth	Recreati	1990		В		08-2007
Rosenfeld Pond Dam	Colesville (T)	Still Creek	Dug Road	0.0 miles	Earth	Recreati on and Wildlife	1996		В		01-1997

Name	Municipality	River	Nearest Population (NP)	Distance to NP (miles)	Dam Type	Purpose	Year Comp leted	Owner	Downst ream Hazard	Emerg. Plan (Y/N)	Last Inspected
_				()	7,10	Pond				(333)	
Agfa Lake Dam	Windsor (T)	Occanum Lake			Earth	Recreati on			В		07-2009
Deposit Resevoir Dam	Sanford (T)	Delaware	Resevoir Road	0.0 miles	Earth	Recreati on			В		08-2007
White Birch Lake Dam	Windsor (T)	Susquehanna			Earth	Recreati on	1949		В		08-2007
Beaver Lake Dam	Windsor (T)	Susquehanna	Beaver Lake Circle Road	0.2 miles	Concrete Gravity	Recreati on	1935		В		08-2007
Joseph Torch Lake Dam	Windsor (T)	Honey Hollow			Earth	Recreati on	1966		В		10-2010
Conklin Players Club Dam	Conklin (T)	Susquehanna	Conklin Road	0.5 miles	Earth	Other	1990		В		08-2007
Broome Corporate Park Pond Dam #1	Conklin (T)	Susquehanna	Conklin Road		Earth	Flood Control & SWM	1987	Broome IDA	В		07-2009
Tripp-Cline Wildlife Development Dam	Binghamton (T)	Horton	Cline Road	0.2 miles	Earth	Recreati on	1949		В		07-1994
Vestal Hills Golf Club Dam	Binghamton (T)	???	Foland Road	0.2 miles	Earth	Recreati on			В		07-2009
Blue Top Dam	Conklin (T)	Phelps Creek			Earth	Recreati on	2000		В		07-2009
Huntley Dam	Conklin (T)	Susquehanna	Hardie Road	0.1 miles	Earth	Recreati on	1964		В		08-2007

Source: Broome County GIS

Downstream Hazards: A = Low Hazard; B = Intermediate hazard; C = High hazard

C = City; T= Town; V = Village

Levees

According to the BC GIS data, there are 68 floodwalls and levees located throughout Broome County. Further information on levees in Broome County can be found in Section 5.4.1.

Table 4-28. Floodwalls and Levees in Broome County

Flooding Source	Levee Type	Nearest Community	Cost	Last Inspection
Finch Hollow Creek	Riverine	Village of Johnson City	TBD	TBD
Susquehanna River	Riverine	Village of Endicott	TBD	TBD
Susquehanna River and Choconut Creek	Riverine	Vestal	TBD	TBD
Susquehanna River	Riverine	Vestal	TBD	TBD
Chenango River	Riverine	Village of Port Dickinson	TBD	TBD
Chenango River	Riverine	Village of Port Dickinson	TBD	TBD
Tioughnioga River	Riverine combined levee and flood wall	Village of Lisle	TBD	TBD
Tioughnioga River	Riverine	Village of Whitney Point	TBD	TBD
Manticoke	Riverine	Union	TBD	TBD
Chenango River	Riverine combined levee and flood wall	City of Binghamton	TBD	TBD
Chenango River	Riverine combined levee and flood wall	City of Binghamton	TBD	TBD
Susquehanna River	Riverine combined levee and flood wall	City of Binghamton	TBD	TBD
Susquehanna River	Riverine combined levee and flood wall	City of Binghamton	TBD	TBD
Susquehanna River	Riverine combined levee and flood wall	City of Binghamton	TBD	TBD
Susquehanna River	Riverine combined levee and flood wall	City of Binghamton	TBD	TBD

Source: BC GIS TBD = To be determined

Other Facilities (User Defined)

The user-defined facilities category includes all assets that the Steering Committee and participating municipalities deemed critical to include in the inventory and that do not fit within a pre-defined HAZUS-MH facility category. These facilities include municipal halls and County-owned buildings, etc. Table 4-29 below lists all user-defined facilities identified in Broome County.

Table 4-29. User Defined Facilities in Broome County

Name	Address	Municipality	Type	RCV	Building Type	Backup Power
Barker Town Hall	151 Hyde Street	Barker (T)	Poll	TBD	TBD	TBD
Barker Highway Garage	7658 Route 79	Barker (T)	Poll	TBD	TBD	TBD
Chenango Forks Post Office	6554 Route 79	Barker (T)	Post Office	TBD	TBD	TBD
Barker Town Hall		Barker (T)	Municipal Hall	TBD	TBD	TBD
Catholic Charities	290 Front Street	Binghamton (C)	Poll	TBD	TBD	TBD
Holy Spirit Church Recreation Hall	358 Clinton Street	Binghamton (C)	Poll	TBD	TBD	TBD
First Ward Senior Citizens Center	226 Clinton Street	Binghamton (C)	Poll	TBD	TBD	TBD
Thomas Jefferson School	151 Helen Street	Binghamton (C)	Poll	TBD	TBD	TBD
Seton Catholic Central High School	70 Seminary Avenue	Binghamton (C)	Poll	TBD	TBD	TBD
Saint Patricks Parish Center Lobby	58 Oak Street	Binghamton (C)	Poll	TBD	TBD	TBD
Temple Concord	9 Riverside Drive	Binghamton (C)	Poll	TBD	TBD	TBD
Boulevard United Methodist Church	113 Grand Boulevard	Binghamton (C)	Poll	TBD	TBD	TBD
Saint Thomas Aquinas Church	Aquinas Street	Binghamton (C)	Poll	TBD	TBD	TBD
Ross Memorial Church	80 Mitchell Avenue	Binghamton (C)	Poll	TBD	TBD	TBD
Saint John The Evangelist Church	1263 Vestal Avenue	Binghamton (C)	Poll	TBD	TBD	TBD
Theodore Roosevelt School	9 Ogden Street	Binghamton (C)	Poll	TBD	TBD	TBD
City Fire Station Quint 3	W State Street	Binghamton (C)	Poll	TBD	TBD	TBD
Broome County Library, Decker Room	185 Court Street	Binghamton (C)	Poll	TBD	TBD	TBD
City Fire Station Engine 4	176 Robinson Street	Binghamton (C)	Poll	TBD	TBD	TBD
Calvin Coolidge School	261 Robinson Street	Binghamton (C)	Poll	TBD	TBD	TBD
Fairview-Good Shepard Home	80 Fairview Avenue	Binghamton (C)	Poll	TBD	TBD	TBD
Conklin Avenue First Baptist Church	91 Baldwin Street	Binghamton (C)	Poll	TBD	TBD	TBD
Saratoga Apartments Community Room	60 Saratoga Avenue	Binghamton (C)	Poll	TBD	TBD	TBD
Carlisle Apartments Management Building	150 Moeller Street	Binghamton (C)	Poll	TBD	TBD	TBD
American Legion Post 1645	177 Robinson Street	Binghamton (C)	Poll	TBD	TBD	TBD
Knights of Columbus	136 Park Avenue	Binghamton (C)	Poll	TBD	TBD	TBD
Trinity House	118 Oak Street	Binghamton (C)	Poll	TBD	TBD	TBD

Name	Address	Municipality	Туре	RCV	Building Type	Backup Power
Unitarian Universalist Congregation	183 Riverside Drive	Binghamton (C)	Poll	TBD	TBD	TBD
Tabernacle United Methodist Church	83 Main Street	Binghamton (C)	Poll	TBD	TBD	TBD
Cross Point Community Church	1 Grand Boulevard	Binghamton (C)	Poll	TBD	TBD	TBD
Community Center	45 Exchange Street	Binghamton (C)	Poll	TBD	TBD	TBD
Binghamton Main Post Office	115 Henry St	Binghamton (C)	Post Office	TBD	TBD	TBD
Southview Post Office	1213 Vestal Ave	Binghamton (C)	Post Office	TBD	TBD	TBD
Sgt. Peters Carrier Annex	120 Chenango St	Binghamton (C)	Post Office	TBD	TBD	TBD
East Side Post Office	245 Robinson St	Binghamton (C)	Post Office	TBD	TBD	TBD
Westview Post Office	146 Main St	Binghamton (C)	Post Office	TBD	TBD	TBD
BC Public Library - Central Library		Binghamton (C)	Library	TBD	TBD	TBD
NYSEG Stadium		Binghamton (C)	Community Facility	TBD	TBD	TBD
The Forum		Binghamton (C)	Community Facility	TBD	TBD	TBD
Veterans Memorial Arena		Binghamton (C)	Community Facility	TBD	TBD	TBD
Roberson Museum		Binghamton (C)	Community Facility	TBD	TBD	TBD
Ross Park Zoo		Binghamton (C)	Community Facility	TBD	TBD	TBD
Tri-Cities Opera		Binghamton (C)	Community Facility	TBD	TBD	TBD
Binghamton City Hall	_	Binghamton (C)	Historic Place	TBD	TBD	TBD
Broome County Courthouse	_	Binghamton (C)	Historic Place	TBD	TBD	TBD
171-177 Clinton Street		Binghamton (C)	Historic Place	TBD	TBD	TBD
Christ Church		Binghamton (C)	Historic Place	TBD	TBD	TBD
Alfred Dunk House		Binghamton (C)	Historic Place	TBD	TBD	TBD
George F. Johnson Recreation Park Carousel		Binghamton (C)	Historic Place	TBD	TBD	TBD
General Edward F. Jones House		Binghamton (C)	Historic Place	TBD	TBD	TBD
New York State Inebriate Asylum	_	Binghamton (C)	Historic Place	TBD	TBD	TBD
Phelps Mansion		Binghamton (C)	Historic Place	TBD	TBD	TBD
Roberson Mansion		Binghamton (C)	Historic Place	TBD	TBD	TBD
Ross Park Carousel		Binghamton (C)	Historic Place	TBD	TBD	TBD
South Washington Street Parabolic Bridge		Binghamton (C)	Historic Place	TBD	TBD	TBD

Name	Address	Municipality	Туре	RCV	Building Type	Backup Power
Trinity Memorial Church		Binghamton (C)	Historic Place	TBD	TBD	TBD
John T. Whitmore House		Binghamton (C)	Historic Place	TBD	TBD	TBD
Jonas M. Kilmer House		Binghamton (C)	Historic Place	TBD	TBD	TBD
Saints Cyril Methodius Slovak Roman Catl	nolic Sch	Binghamton (C)	Historic Place		TBD	TBD
The Forum		Binghamton (C)	Historic Place	TBD	TBD	TBD
J. Stewart Wells House		Binghamton (C)	Historic Place	TBD	TBD	TBD
Emmanuel Church of the Evangelical Association		Binghamton (C)	Historic Place	TBD	TBD	TBD
Bundy House		Binghamton (C)	Historic Place	TBD	TBD	TBD
Binghamton City Hall		Binghamton (C)	Municipal Hall	TBD	TBD	TBD
Hawleyton United Methodist Church	901 Hawleyton Road	Binghamton (T)	Poll	TBD	TBD	TBD
Binghamton Town Hall	279 Upper Park Avenue	Binghamton (T)	Poll	TBD	TBD	TBD
Town Community Center	1905 Coleman Road	Binghamton (T)	Poll	TBD	TBD	TBD
Old Hawleyton Methodist Episcopal Church		Binghamton (T)	Historic Place	TBD	TBD	TBD
Binghamton Town Hall		Binghamton (T)	Municipal Hall	TBD	TBD	TBD
Chenango Bridge Fire Station 2	320 Kattelville Road	Chenango (T)	Poll	TBD	TBD	TBD
Chenango Bridge Fire Station 1	17 Kattelville Road	Chenango (T)	Poll	TBD	TBD	TBD
Chenango Town Hall	1259 Route 12	Chenango (T)	Poll	TBD	TBD	TBD
Chenango Fire Station 1	86 Castle Creek Road	Chenango (T)	Poll	TBD	TBD	TBD
Chenango Bridge Methodist Church	740 River Road	Chenango (T)	Poll	TBD	TBD	TBD
Kattelville Athletic	2450 Route 12	Chenango (T)	Poll	TBD	TBD	TBD
Chenango Fire Station 2	1045 Castle Creek Road	Chenango (T)	Poll	TBD	TBD	TBD
Chenango Forks High School	1 Gordon Drive	Chenango (T)	Poll	TBD	TBD	TBD
Castle Creek Post Office	1094 Castle Creek Rd	Chenango (T)	Post Office	TBD	TBD	TBD
Chenango Bridge Post Office	511 Main St	Chenango (T)	Post Office	TBD	TBD	TBD
Colesville Town Hall	788 Welton Street	Colesville (T)	Poll	TBD	TBD	TBD
Sanitaria Springs Fire Station	811 Route 7	Colesville (T)	Poll	TBD	TBD	TBD
Colesville Volunteer Ambulance Squad	30 King Road	Colesville (T)	Poll	TBD	TBD	TBD
Harpursville Post Office	3619 Route 79	Colesville (T)	Post Office	TBD	TBD	TBD

Name	Address	Municipality	Туре	RCV	Building Type	Backup Power
Tunnel Post Office	688 Tunnel Rd	Colesville (T)	Post Office	TBD	TBD	TBD
Nineveh Post Office	3035 Route 7	Colesville (T)	Post Office	TBD	TBD	TBD
Nineveh Public Library		Colesville (T)	Library	TBD	TBD	TBD
Ouaquaga Lenticular Truss Bridge		Colesville (T)	Historic Place	TBD	TBD	TBD
Harpursville United Methodist Church		Colesville (T)	Historic Place	TBD	TBD	TBD
Colesville Town Hall		Colesville (T)	Municipal Hall	TBD	TBD	TBD
Conklin Fire Station 1	1034 Conklin Road	Conklin (T)	Poll	\$510,519	Masonry	Y
Conklin Fire Station 2	655 Conklin Forks Road	Conklin (T)	Poll	\$126,322	Masonry	Υ
Conklin Town Hall	1271 Conklin Road	Conklin (T)	Poll	\$2,136,743	Wood	N
Conklin Community Center	956 Conklin Road	Conklin (T)	Poll	\$108,696	Masonry	N
Conklin Post Office	1099 Conklin Rd	Conklin (T)	Post Office	\$256,579	Wood	N
Corbettsville Post Office	10 Corbettsville Rd	Conklin (T)	Post Office	\$75,181	Wood	N
Conklin Town Hall	1271 Conklin Road	Conklin (T)	Historic Place	\$2,136,743	Masonry	N
Conklin Town Hall	1271 Conklin Road	Conklin (T)	Municipal Hall	\$2,136,743	Wood	N
Sanford Town Hall	91 Second Street	Deposit (V)	Poll	TBD	TBD	TBD
Deposit Post Office	8 Dean St	Deposit (V)	Post Office	TBD	TBD	TBD
Deposit Free Library		Deposit (V)	Library	TBD	TBD	TBD
State Theater		Deposit (V)	Historic Place	TBD	TBD	TBD
Deposit Village Hall		Deposit (V)	Municipal Hall	TBD	TBD	TBD
Sanford Town Hall		Deposit (V)	Municipal Hall	TBD	TBD	TBD
Prospect Terrace Fire Station	2 Girard Avenue	Dickinson (T)	Poll	TBD	TBD	TBD
Sunrise Terrace Community Center	20 Terrace Drive	Dickinson (T)	Poll	TBD	TBD	TBD
BOCES	435 Glenwood Road	Dickinson (T)	Poll	TBD	TBD	TBD
Cutler Gardens		Dickinson (T)	Community Facility	TBD	TBD	TBD
Dickinson Town Hall		Dickinson (T)	Municipal Hall	TBD	TBD	TBD
BOCES Endicott Learning Center	23 Jackson Avenue	Endicott (V)	Poll	TBD	TBD	TBD
Saint Ambrose School	202 Garfield Avenue	Endicott (V)	Poll	TBD	TBD	TBD
Sons of Italy Hall	126 Odell Avenue	Endicott (V)	Poll	TBD	TBD	TBD

Name	Address	Municipality	Type	RCV	Building Type	Backup Power
Endicott Village Hall	1009 E Main Street	Endicott (V)	Poll	TBD	TBD	TBD
Saint Anthonys School	906 Jenkins Street	Endicott (V)	Poll	TBD	TBD	TBD
Central Methodist Church	17 Nanticoke Avenue	Endicott (V)	Poll	TBD	TBD	TBD
Union Presbyterian Chruch Education Bldg	200 E Main Street	Endicott (V)	Poll	TBD	TBD	TBD
Saints Peter and Paul Russian Orthodox Church	210 Hill Avenue	Endicott (V)	Poll	TBD	TBD	TBD
Endicott Post Office	200 Washington Ave	Endicott (V)	Post Office	TBD	TBD	TBD
Union Station	311 Exchange St	Endicott (V)	Post Office	TBD	TBD	TBD
George F. Johnson Memorial Library		Endicott (V)	Library	TBD	TBD	TBD
Cider Mill Play House		Endicott (V)	Community Facility	TBD	TBD	TBD
Endicott Square Deal Arch		Endicott (V)	Historic Place	TBD	TBD	TBD
George W. Johnson Park Carousel		Endicott (V)	Historic Place	TBD	TBD	TBD
Riverside Cemetery		Endicott (V)	Historic Place	TBD	TBD	TBD
U.S. Post Office - Endicott		Endicott (V)	Historic Place	TBD	TBD	TBD
Endicott Village Hall		Endicott (V)	Municipal Hall	TBD	TBD	TBD
Fenton Town Hall	44 Park Street	Fenton (T)	Poll	TBD	TBD	TBD
Port Crane Fire Station 1	844 Route 369	Fenton (T)	Poll	TBD	TBD	TBD
Binghamton First Church of the Nazarene	1282 Chenango Street	Fenton (T)	Poll	TBD	TBD	TBD
Hillcrest Fire Station	1115 Avenue B	Fenton (T)	Poll	TBD	TBD	TBD
Port Crane Post Office	12 Canal St	Fenton (T)	Post Office	TBD	TBD	TBD
Fenton Free Library		Fenton (T)	Library	TBD	TBD	TBD
National Defense Stockpile Center Stone S	pillway	Fenton (T)	Historic Place		TBD	TBD
Fenton Town Hall		Fenton (T)	Municipal Hall	TBD	TBD	TBD
Primitive Methodist Church	4 Ackley Avenue	Johnson City (V)	Poll	TBD	TBD	TBD
Davis College	400 Riverside Drive	Johnson City (V)	Poll	TBD	TBD	TBD
Johnson City Middle School	601 Columbia Drive	Johnson City (V)	Poll	TBD	TBD	TBD
Union Volunteer Emergency Squad	895 Riverside Drive	Johnson City (V)	Poll	TBD	TBD	TBD
Knights of Columbus Banquet Room	126 Main Street	Johnson City (V)	Poll	TBD	TBD	TBD
Johnson City High School	666 Reynolds Road	Johnson City (V)	Poll	TBD	TBD	TBD

Name	Address	Municipality	Type	RCV	Building Type	Backup Power
SEPP Harry L Dr Apartments	235 Harry L Drive	Johnson City (V)	Poll	TBD	TBD	TBD
Family Enrichment Network	24 Cherry Street	Johnson City (V)	Poll	TBD	TBD	TBD
Johnson City Senior Center	30 Brocton Street	Johnson City (V)	Poll	TBD	TBD	TBD
Bible School Park Post Office	400 Riverside Dr	Johnson City (V)	Post Office	TBD	TBD	TBD
Johnson City Post Office	307 Main St	Johnson City (V)	Post Office	TBD	TBD	TBD
Your Home Public Library		Johnson City (V)	Library	TBD	TBD	TBD
Goodwill Theatre		Johnson City (V)	Historic Place	TBD	TBD	TBD
Johnson City Square Deal Arch		Johnson City (V)	Historic Place	TBD	TBD	TBD
C. Fred Johnson Park Carousel		Johnson City (V)	Historic Place	TBD	TBD	TBD
U.S. Post Office - Johnson City		Johnson City (V)	Historic Place	TBD	TBD	TBD
Your Home Library		Johnson City (V)	Historic Place	TBD	TBD	TBD
Johnson City Village Hall		Johnson City (V)	Municipal Hall	TBD	TBD	TBD
Kirkwood Fire Station 1	295 Main Street	Kirkwood (T)	Poll	\$409,434	Masonry	No
Five Mile Point Fire Station 2	710 Old State Road	Kirkwood (T)	Poll	\$167,044	Masonry/Steel	No
Kirkwood Town Hall	64 Crescent Drive	Kirkwood (T)	Poll	TBD	Wood	No
Five Mile Point Fire Station 1	16 Crescent Drive	Kirkwood (T)	Poll	\$731,698	Masonry	No
Kirkwood Post Office	70 Crescent Dr	Kirkwood (T)	Post Office	\$1,100,629	Wood	No
Kirkwood Town Hall	64 Crescent Drive	Kirkwood (T)	Municipal Hall	TBD	Wood	No
Kirkwood Code Office	41 Francis Street	Kirkwood (T)	Code Enforcement Office	TBD	Wood	No
Lisle Fire Station	9090 Route 79	Lisle (T)	Poll	TBD	TBD	TBD
Lisle Town Hall	9234 Route 79	Lisle (T)	Poll	TBD	TBD	TBD
Killawog Post Office	614 Jennings Creek Rd	Lisle (T)	Post Office	TBD	TBD	TBD
Lisle Town Hall		Lisle (T)	Municipal Hall	TBD	TBD	TBD
Lisle Post Office	8988 Main St	Lisle (V)	Post Office	TBD	TBD	TBD
Lisle Free Libary		Lisle (V)	Library	TBD	TBD	TBD
Lisle Village Hall		Lisle (V)	Municipal Hall	TBD	TBD	TBD
Maine Town Hall	12 Lewis Street	Maine (T)	Poll	TBD	TBD	TBD
East Maine Fire Station	847 E Maine Road	Maine (T)	Poll	TBD	TBD	TBD

Name	Address	Municipality	Type	RCV	Building Type	Backup Power
Most Holy Rosary Parish	2596 Main Street	Maine (T)	Poll	TBD	TBD	TBD
American Legion Post 1390	2419 Route 26	Maine (T)	Poll	TBD	TBD	TBD
Maine Post Office	2597 Route 26	Maine (T)	Post Office	TBD	TBD	TBD
Maine Central School		Maine (T)	Historic Place	TBD	TBD	TBD
Maine Town Hall		Maine (T)	Municipal Hall	TBD	TBD	TBD
Nanticoke Town Hall	755 Cherry Valley Hill Road	Nanticoke (T)	Poll	TBD	TBD	TBD
Glen Aubrey Post Office	3699 Route 26	Nanticoke (T)	Post Office	TBD	TBD	TBD
Nanticoke Town Hall		Nanticoke (T)	Municipal Hall	TBD	TBD	TBD
Port Dickinson Village Hall	770 Chenango Street	Port Dickinson (V)	Poll	TBD	TBD	TBD
Port Dickinson Community Baptist Church	743 Chenango Street	Port Dickinson (V)	Poll	TBD	TBD	TBD
Port Dickinson Village Hall		Port Dickinson (V)	Municipal Hall	TBD	TBD	TBD
Sanford Community House	N Sanford Road	Sanford (T)	Poll	TBD	TBD	TBD
Triangle Fire Station	Main Street	Triangle (T)	Poll	TBD	TBD	TBD
Endwell Fire Station 2	302 Davis Street	Union (T)	Poll	TBD	TBD	TBD
Endwell Fire Station 1	3508 Country Club Road	Union (T)	Poll	TBD	TBD	TBD
George F Johnson Elementary School	999 Taft Avenue	Union (T)	Poll	TBD	TBD	TBD
Charles F Johnson School	715 Paden Street	Union (T)	Poll	TBD	TBD	TBD
West Endicott Fire Station	113 N Page Avenue	Union (T)	Poll	TBD	TBD	TBD
West Corners Fire Station 1	501 Day Hollow Road	Union (T)	Poll	TBD	TBD	TBD
Union Center Christian Church	950 Boswell Hill Road	Union (T)	Poll	TBD	TBD	TBD
Endwell Methodist Church	3301 Watson Boulevard	Union (T)	Poll	TBD	TBD	TBD
Church of the Holy Family Social Hall	3600 Phyllis Street	Union (T)	Poll	TBD	TBD	TBD
Ann G McGuinness School	1301 Union Center-Maine Highway	Union (T)	Poll	TBD	TBD	TBD
Our Saviour Lutheran Church	731 Hooper Road	Union (T)	Poll	TBD	TBD	TBD
Highland Park Gym	801 Hooper Road	Union (T)	Poll	TBD	TBD	TBD
Our Lady of Good Counsel Parish	701 W Main Street	Union (T)	Poll	TBD	TBD	TBD
Union Center Fire Station 2	1209 Taft Avenue	Union (T)	Poll	TBD	TBD	TBD
Maine-Endwell Middle School	1119 Farm to Market	Union (T)	Poll	TBD	TBD	TBD

Name	Address	Municipality	Туре	RCV	Building Type	Backup Power
	Road					
Union Highway Garage	3111 E Main Street	Union (T)	Poll	TBD	TBD	TBD
First Baptist Church of Johnson City	1321 Reynolds Road	Union (T)	Poll	TBD	TBD	TBD
Union Center Fire Station 1	1811 Route 26	Union (T)	Poll	TBD	TBD	TBD
Northminster Presbyterian Church	711 Farm to Market Road	Union (T)	Poll	TBD	TBD	TBD
Endwell Church of Christ	3600 Country Club Road	Union (T)	Poll	TBD	TBD	TBD
Johnson City YMCA	740 Main Street	Union (T)	Poll	TBD	TBD	TBD
Endwell Branch	3223 Lawndale St	Union (T)	Post Office	TBD	TBD	TBD
Highland Park Carousel		Union (T)	Historic Place	TBD	TBD	TBD
Washingtonian Hall		Union (T)	Historic Place	TBD	TBD	TBD
West Endicott Park Carousel		Union (T)	Historic Place	TBD	TBD	TBD
Union Town Hall		Union (T)	Municipal Hall	TBD	TBD	TBD
Vestal Fire Company 2	2513 Route 26	Vestal (T)	Poll	TBD	TBD	TBD
Jewish Community Center	500 Clubhouse Road	Vestal (T)	Poll	TBD	TBD	TBD
Vestal Fire Company 3	2164 Old Owego Road	Vestal (T)	Poll	TBD	TBD	TBD
Vestal Fire Company 4	3341 Vestal Parkway East	Vestal (T)	Poll	TBD	TBD	TBD
Calvary Methodist Church	3505 Vestal Parkway East	Vestal (T)	Poll	TBD	TBD	TBD
Grace Lutheran Church	709 Main Street	Vestal (T)	Poll	TBD	TBD	TBD
American Legion Post 89	Legion Street	Vestal (T)	Poll	TBD	TBD	TBD
BU Student Union Lobby	4400 Vestal Parkway East	Vestal (T)	Poll	TBD	TBD	TBD
Memorial Park Baptist Church	1013 Front Street	Vestal (T)	Poll	TBD	TBD	TBD
Valleyview Alliance Church	11 Foster Road	Vestal (T)	Poll	TBD	TBD	TBD
Mormon Church of Latter Day Saints	305 Murray Hill Road	Vestal (T)	Poll	TBD	TBD	TBD
Vestal Middle School	600 S Benita Boulevard	Vestal (T)	Poll	TBD	TBD	TBD
Seventh-Day Adventist Church	834 Bunn Hill Road	Vestal (T)	Poll	TBD	TBD	TBD
Evangelical Free Church	232 Pierce Hill Road	Vestal (T)	Poll	TBD	TBD	TBD
Vestal Fire Company 1	116 N Main Street	Vestal (T)	Poll	TBD	TBD	TBD
Vestal Public Library	320 Vestal Parkway East	Vestal (T)	Poll	TBD	TBD	TBD

Name	Address	Municipality	Type	RCV	Building Type	Backup Power
Vestal Center Methodist Church	472 West Hill Road	Vestal (T)	Poll	TBD	TBD	TBD
Vestal Post Office	117 Rano Blvd	Vestal (T)	Post Office	TBD	TBD	TBD
BU Post Office	4400 Vestal Pkwy E	Vestal (T)	Post Office	TBD	TBD	TBD
Vestal Public Library		Vestal (T)	Library	TBD	TBD	TBD
Anderson Center		Vestal (T)	Community Facility	TBD	TBD	TBD
Drovers Inn		Vestal (T)	Historic Place	TBD	TBD	TBD
Rounds House		Vestal (T)	Historic Place	TBD	TBD	TBD
Vestal Central High School		Vestal (T)	Historic Place	TBD	TBD	TBD
Vestal Town Hall		Vestal (T)	Municipal Hall	TBD	TBD	TBD
Triangle Town Hall	2612 Liberty Street	Whitney Point (V)	Poll	TBD	TBD	TBD
Whitney Point Post Office	2643 Main St	Whitney Point (V)	Post Office	TBD	TBD	TBD
Mary Wilcox Memorial Library		Whitney Point (V)	Library	TBD	TBD	TBD
Grace Episcopal Church		Whitney Point (V)	Historic Place	TBD	TBD	TBD
Whitney Point Village Hall		Whitney Point (V)	Municipal Hall	TBD	TBD	TBD
Triangle Town Hall		Whitney Point (V)	Municipal Hall	TBD	TBD	TBD
West Windsor Fire Station	9 Karla Drive	Windsor (T)	Poll	TBD	TBD	TBD
West Windsor Baptist Church	168 North Road	Windsor (T)	Poll	TBD	TBD	TBD
Windsor High School	1191 Route 79	Windsor (T)	Poll	TBD	TBD	TBD
Windsor Fire Station 1	4 Academy Street	Windsor (V)	Poll	TBD	TBD	TBD
Windsor Community House	107 Main Street	Windsor (V)	Poll	TBD	TBD	TBD
Windsor Post Office	652 Old Route 17	Windsor (V)	Post Office	TBD	TBD	TBD
Jedediah Hotchkiss House		Windsor (V)	Historic Place	TBD	TBD	TBD
Windsor Town Hall		Windsor (V)	Municipal Hall	TBD	TBD	TBD
Windsor Village Hall		Windsor (V)	Municipal Hall	TBD	TBD	TBD
Hillcrest Depot		Fenton (T)		TBD	TBD	TBD

Source: Broome County GIS

C = City; T = Town; TBD = To be determined V = Village